

City of Turlock Development Services Department Engineering Division

Request for Proposals

Request for Proposals: Roads Repair Program: Implementation and Planning

Submit Proposals to:
City of Turlock
Development Services Department
Engineering Division
Attention: Nathan Bray, P.E.
156 South Broadway, Suite 150
Turlock, CA 95380

Proposal Submission Deadline Friday, August 20, 2021 4:00 p.m. PST

Questions with regard to submissions, process or proposals can be directed to:

Nathan Bray, P.E., Interim Director of Development Services / City Engineer

Development Services Department

Engineering Division

156 South Broadway, Suite 150

Turlock, CA 95380

(209) 668-5599 x 4435

nbray@turlock.ca.us

Introduction

The City of Turlock (City) is accepting proposals from qualified firms to develop a plan to efficiently and effectively utilize Measure A tax revenue to rehabilitate all City of Turlock roads in need of repair within five years. All interested parties are required to submit proposals in accordance with the conditions and dates outlined in this Request for Proposals (RFP).

Background

City Data:

The City of Turlock (City) is a municipal city in the central San Joaquin Valley of California with a population of approximately 75,000. The City was incorporated in 1908 and has been a key agricultural destination since incorporation. Over the decades, the City has grown to accommodate residential, commercial and industrial uses, however has remained true to the early agricultural focus. The City has several master plan and specific plan areas that contains much of the recent growth. Much like other central valley towns, the City of Turlock's road infrastructure has degraded due to insufficient funding for maintenance activities. The City of Turlock is not located in a flood plain zone, experiences 12 inches of precipitation annually, and has consistently sandy soil. The City has approximately 252 centerline miles and 508 lane miles of pavement. Additionally, the City has assessment districts that provide funding for preventative maintenance treatments approximately every seven years.

Pavement Management System:

The City is subscribed to StreetSaver, a pavement management software that models the current Pavement Condition Index (PCI) of all road segments in the City based on visual inspections of all City roads performed in 2013. City staff update StreetSaver condition data as improvement projects are completed which improve segments of the road network. As of this writing, StreetSaver calculates an average city-wide PCI value of 55 out of 100, which is 7 points lower than 2016. Based on an analysis provided by StreetSaver, the estimated construction cost to bring all roads within the City up to a PCI of at least 80 is \$230,000,000. The existing decision tree developed and incorporated into StreetSaver is included as an attachment. Additionally, recent StreetSaver data and classification / PCI map can be found in the attachments.

Funding Sources:

Prior to 2017, the City received approximately \$2,900,000 annually from gas tax and federal grants for road maintenance purposes. Those funds were used for road maintenance ranging from staff costs for pothole repair and line striping maintenance to road rehabilitation construction projects. In 2017, Stanislaus County passed Measure L, a ½ cent sales tax measure specifically for rehabilitation of roads and the State of California implemented funding to California agencies for SB1. Together, both Measure L and SB1 have added approximately \$4,900,000 annually to the City's budget for road rehabilitation for a total of \$7,800,000 when taken together with the approximate \$2,900,000 annual revenue from gas tax and federal grants. After expenditures for annual maintenance

activities, approximately \$4,900,000 is available for allocation to road rehabilitation projects. In November 2020, City of Turlock residents passed Measure A, a ¾ cent sales tax measure for general City services. It is estimated that Measure A will generate an additional \$11,000,000 annually for the City of Turlock. The City Council and the community have expressed that repairing the City's roads is a top priority. As part of the Fiscal Year 2021-2022 budget, the City Council unanimously approved allocating 50% of the fiscal year's Measure A revenue, projected at approximately \$5,600,000, towards road rehabilitation.

Roads Program Initiative:

In the Spring of 2021, the mayor announced a roads program initiative which has the following goals:

- Increase the funding for road rehabilitation projects
- Prepare more shovel ready projects
- Explore expedited project delivery
- Rehabilitate all roads in the City within 5 years

The City of Turlock does not have the in-house staffing resources necessary to create a plan to finance, evaluate, select, design, and construct the desired road repair projects within the 5-year timeframe set forth by the mayor. Therefore, the City is seeking a consultant to work with City staff and the City Council to develop this plan.

The road maintenance and repair needed will vary depending upon the individual road condition and can vary from treatments including but not limited to crack seal, slurry seal, micro-surfacing, cape seals, multilayer treatments, pavement grinding, thin lift asphalt overlays, cold in-place recycling (CIR), full depth reclamation (FDR), and total reconstruction. Ancillary activities required by road repair include traffic striping, coordination with all utility companies, and ADA upgrades, specifically, construction of accessible curb ramps when adjacent to a prepared surface for pedestrian use.

Project Milestones

Proposals due:

Review and ranking of proposals:

Interview of firms:

August 20, 2021

August 23-27, 2021

September 6-10, 2021

Award of Contract:

October 26, 2021

Scope of Services to be Provided by Consultant

- ➤ Prepare a plan to rehabilitate all Turlock roads in need of repair for a period of five years, beginning with the award of the consultant agreement. The plan should consider the following, at a minimum:
 - o PCI
 - StreetSaver analysis tools
 - Life-cycle pavement maintenance costs

- Grouping of street segments into logical individual capital improvement projects
- o Traffic impacts on the community due to concurrent detours
- Known utility projects involving trench patch paving to be completed by City (water, sewer, storm drain) and other utility companies
- Proposed treatment types
- Available funding per the following hypothetical scenarios at a minimum:
 - Up front bond proceeds totaling the amount needed to bring all roads within the City up to a PCI of at least 80 (StreetSaver value)
 - Up front bond proceeds totaling an amount that equals the annual bond repayment costs of \$5,500,000 available at the end of year 1
 - Up front bond proceeds totaling \$50,000,000 available at the end of year 1
 - Annual road rehabilitation budget of \$10,500,000

The plan shall be developed based on an evaluation of the street network system, and shall include both maps and tables which clearly portrays the following:

- o Treatments (maintenance vs rehabilitation)
- Locations
- o Construction Year (i.e. year 1, year 2, year 3, etc.)
- Estimated design and construction cost

The consultant shall research funding opportunities and options and provide recommendations to the City to implement the plan given the available options. The consultant shall research funding options which include but shall not be limited to:

- o G.O. Bonds
- Lease-Revenue Bonds
- o Total costs, including financing, of bonds
- o Federal/State grant opportunities
- Creative funding opportunities
- ➤ The consultant shall make recommendations on a maintenance plan which City may elect to implement after the initial 5-year repair program has ended. The maintenance plan shall include estimated costs and possible funding options for the continued maintenance of the roadway network after the initial repairs are made. Examples of continued treatments include pot hole repair, fog seal, crack seal, slurry seal, and micro-surface applications. The plan shall include:
 - Treatments
 - Locations
 - o Construction Year (i.e. year 1, year 2, year 3, etc.)
 - Estimated design and construction cost
- The consultant shall present the plan and financing options to City Council for discussion and approval as identified below:
 - Initial presentation to Council
 - In person presentation

- Provide recommendations to City Engineer at least 6 weeks prior to Council meeting for agendizing the materials
- Follow-up presentation to Council
 - o In person presentation, 1 month after initial presentation
 - Recommendations to City Engineer at least 2 weeks prior to Council meeting
- Final Presentation to Council
 - o In person presentation, 2 weeks after follow up presentation
 - Recommendations to City Engineer at least 1 week prior to Council meeting

Assumptions

With City Council approval, a successful Consultant may be awarded professional services agreement ("Agreement"). At the discretion of the City, deliverables shall be provided to the City in the form of hard copies as well as electronic copies for all specifications, reports, and all documents, including but not limited to: plans, analysis and specifications, and any necessary technical data.

The City Engineer, or designee, will be the main point of contact to facilitate the various services requested. The selected Consultant shall have or obtain a City of Turlock business license prior to performing any of the work listed in the Agreement.

The City will screen and evaluate proposals primarily on the basis of demonstrated professional expertise. The Consultant shall be chosen on the basis of the firm's demonstrated competence, abilities and overall professional qualifications. The City reserves the right to enter into agreements with multiple consultants.

Requests for Information (RFI) must be addressed in writing and directed to the contact person specified on the front page of this RFP. An RFI sent to any other contact person may be subject to delay or may not be received at all. If the City determines that a response to a RFI is necessary for clarification, a response will be issued in writing via an addendum emailed to those listed as a "planholder" on the City's website. In order to receive notification of addenda, potential proposers must have downloaded the RFP from the City's website and selected the option to be placed on the planholder's list (http://ci.turlock.ca.us/capitalprojects/projectsouttobid). RFIs may not be considered if submitted within (96) hours of the stated proposal submission deadline. Verbal responses may not be relied upon; all official City responses to an RFI shall be in writing.

Proposal Content

The City requires each Consultant to submit a proposal clearly addressing all of the requirements outlined in the RFP. The proposal shall be limited to 30 pages (not including a cover page) and must include a minimum of three recent or current client references, which include the address and telephone number of each reference. Resumes and a company qualification brochure may be added to the 30-page proposal, provided they are located in an Appendix at the back of the proposal. Material contained in appendices will

not be used for evaluation purposes in the ranking of proposals. Though the Consultant may submit a proposal organized according to his preference, it must be clear and concise.

Should a consultant have concerns about meeting any requirements of this RFP they may include a clearly labeled subsection within an appendix with individual statements specifically identifying their concerns and exceptions. If no exceptions are stated the City shall assume the consultant understands all of the requirements of the RFP, including the professional services agreement, and takes no exceptions to them. The requirements and expectations stated within this RFP shall be included in the Agreement as an exhibit.

The City is seeking a qualified consultant that demonstrates extensive knowledge and experience in providing professional environmental study services. Each proposal must contain a statement of qualifications that that includes the following information:

- 1. General Information Provide the name, address, and telephone number of the individual or firm, as well as the name of the person authorized to negotiate contract terms and make binding agreements. Include the professional qualifications necessary for completing the work;
- 2. Consultants approach to the work contemplated Provide the approach proposed to evaluate and formulate the recommendations for road repairs as well as the approach for funding.
- 3. Similar Projects Provide examples of similar projects for both evaluation and recommendation for road repairs as well as alternative funding sources.
- 4. Background Provide background and history of the company's consulting experience which specifically addresses the organization's knowledge and experience. Use of a resume attachment is acceptable;
- 5. Services and History– Provide a list of available services as well as a listing and description of work completed;
- 6. Response Time Description of individual or firm's resources that allow for a timely delivery of services, including the names and qualifications of the firm's staff that will be working with the City of Turlock;
- 7. Labor Estimate Provide the estimated number of personnel hours, broken down by task and job title, that your firm will engage in to complete the scope of services. This estimate should be displayed in the form of a table which identifies key tasks to be performed by various employees' job titles. Do not include hourly rates or extended costs in the labor estimate table.
- 8. Fees –In a separately sealed envelope, provide a fee schedule. Extend the cost of each task to be performed by each job title in the labor estimate (see above) with the respective hourly rate. Break down the fee by in-house labor and subcontractor fees. Include any direct or indirect costs not covered in the hourly rates of employees, and clearly indicate the not to exceed cost of the work. The contract

price shall be based on a lump sum, not to exceed cost. Clearly identify any optional tasks that are not included in the base fee. Each proposal shall provide hourly rates of staff. This fee information will not be used as a determining factor as to which firm to be awarded an agreement but will be used as a basis of compensation for the Professional Services Agreement;

- 9. Public Agencies Include narrative description of experience with public agencies, if any;
- 10. References Provide three or more references that can supply information on the quality of the services provided by your firm during the past two years. In addition, include descriptions of three samples of work (i.e. projects) that contain, at a minimum: the name or title of the project, the location(s) of the project, the name of the contracting agency, the total project budget, and a brief project description. The City is not requesting copies of any deliverables provided as part of the previous work; rather, just a summary of the work performed. Copies of the actual deliverables may be provided, as long as they are included in an appendix. The three references may or may not be affiliated with the three samples of work provided.

Proposal Submission

Once submitted, all proposals become public records and subject to disclosure, either in part or in whole, under the California Public Records Act. No amendment, addendum, or modification will be accepted to a proposal after the deadline for the submission of proposals. A public opening of proposals will not be held.

The consultant shall provide the information requested within the RFP. The consultant's proposal to this RFP consists of the consultant's response to the information requested. Proposals should provide a straight forward and concise presentation adequate to satisfy the requirements of this RFP. Consultants may attach relevant information and documentation not specifically requested.

The consultant shall hand-deliver or mail their proposal to the City at the address listed on the front page of the RFP so that the proposal is received no later than the date and time specified. This time and date is fixed and extensions will not be granted. The City does not recognize the U.S. Postal Service, its postmarks or any other organization as its agent for purposes of receiving proposals. All proposals received after the deadline will be rejected.

The consultant shall provide three (3) printed, bound copies of their proposal as well as one electronic copy (in PDF format) of their proposal on USB flash drive to be considered responsive. All materials submitted will become property of the City and returned only at the City's option.

Proposal Selection

Proposals will be reviewed by City staff and evaluated to determine which proposal(s) best meet the criteria of the RFP. The final selection will be based on completeness, experience with agencies, technical merit, cost competitiveness and time to perform. It is the City's

intention to select at least one firm that has sufficient expertise to handle the variety of projects the City undertakes thereby minimizing the involvement of other firms. However, the City reserves the right to select and contract with more than a single firm for the specified services.

The City reserves the right, without qualification, to:

- 1. Reject all proposals.
- 2. Exercise discretion and apply its judgment with respect to any proposals submitted
- 3. Select proposals which qualify based on the following factors:
 - a. Understanding of the work to be done,
 - b. Experience with similar kinds of work,
 - c. Quality of staff for work to be done,
 - d. Capability of developing innovative or advanced techniques,
 - e. Familiarity with state and federal procedures,
 - f. Demonstrated technical ability,
 - g. Financial responsibility,
- 4. City staff will review and rank proposals received from consultants and recommend the consultant(s) to receive a professional services agreement for the work type specified within this RFP.

A professional services agreement will be presented to the City Council for its approval. City staff shall notify the selected Consultant of the final approval of the contract by the City Council.

Selection Interviews

The City reserves the right to hold selection interviews with any consultant submitting a proposal under this solicitation. These interviews will be held solely at the discretion of the City and after the proposal ranking process. The intent of the City is to hold interviews only with top-ranking consultants based on the proposal selection process. The interviews would be attended by representatives of the City as well as the Consultant's staff identified to provide the scope of services. The selection interview will be used to gain further insight into the consultant's capabilities for the purpose of providing staff recommendation to the City Council.

Attachments

- 1. Street Saver Data
- 2. Existing Decision Tree
- 3. Classification / PCI Map
- 4. Sample Professional Services Agreement

| Street Name | Section ID | Current PC |
|------------------------|------------|------------|
| 20TH CENTURY BLV - 001 | 2001-A | 70 |
| 20TH CENTURY BLV - 001 | 2001-B | 53 |
| 20TH CENTURY BLV - 001 | 2002-A | 55 |
| 3RD ST - 002 | 487 | 46 |
| 3RD ST - 002 | 488-A | 0 |
| 3RD ST - 002 | 488-B | 45 |
| 3RD ST - 002 | 488-PCC | 0 |
| 3RD ST - 002 | 489 | 42 |
| 3RD ST - 002 | 490-A | 19 |
| 4TH ST - 003 | 534-A | 6 |
| 5TH ST - 004 | 1263-A | 10 |
| 5TH ST - 004 | 1265 | 13 |
| 5TH ST - 004 | 1266-A | 20 |
| 5TH ST - 004 | 1271 | 14 |
| 5TH ST - 004 | 1272 | 0 |
| 5TH ST - 004 | 1273 | 0 |
| 5TH ST - 004 | 1274 | 0 |
| 5TH ST - 004 | 1275 | 1 |
| 5TH ST - 004 | 160-A | 60 |
| 5TH ST - 004 | 162-A | 78 |
| 6TH ST - 005 | 484 | 38 |
| 6TH ST - 005 | 485 | 12 |
| 7TH ST - 006 | 437 | 42 |
| 7TH ST - 006 | 470 | 0 |
| 8TH ST - 007 | 439-1 | 64 |
| 9TH ST - 008 | 290 | 0 |
| 9TH ST - 008 | 291 | 35 |
| 9TH ST - 008 | 292-A | 15 |
| A ST - 009 | 519-A | 21 |
| ABBEY CT - 010 | 3422 | 87 |
| ABIGAIL LN - 011 | 2450-A | 84 |
| ACME CT - 012 | 576 | 83 |
| ADAMS ST - 013 | 3323-A | 91 |
| ADDISON DR - 014 | 3016-A | 86 |
| ADRIAN ST - 015 | 2060 | 38 |
| ADRIAN ST - 015 | 2061 | 38 |
| AHERN CT - 016 | 2898 | 88 |
| AHLEM WY - 017 | 2454-A | 84 |
| AKRON DR - 018 | 2479 | 53 |
| ALASKA ST - 019 | 504 | 43 |
| ALBA CT - 020 | 3507 | 87 |
| ALBOROUGH CT - 021 | 756 | 61 |
| ALDERSGATE CT - 022 | 2014 | 80 |
| ALEX WY - 023 | 2445-A | 93 |
| | | |
| ALEX WY - 023 | 2447-A | 88 |

| Street Name | Section ID | Current PCI |
|------------------------|----------------|-------------|
| ALFREDA ST - 025 | 1746-A | 12 |
| ALMOND AVE - 026 | 1746-A 1418 | 47 |
| | | |
| ALMOND AVE - 026 | 1419 1420-A | 60 41 |
| ALMOND AVE - 026 | | |
| ALPHA RD - 027 | 1604 | 37 |
| ALPHA RD - 027 | 1605 | 79 75 |
| ALPHA RD - 027 | 1606-A | 75 |
| ALTA VISTA ST - 028 | 3354-A | 90 |
| ALTA VISTA ST - 028 | 3354-B | 85 |
| AMBERWOOD LN - 029 | 107 | 55 |
| AMBERWOOD LN - 029 | 108-B | 84 |
| AMBERWOOD LN - 029 | 108-C | 77 |
| AMETHYST WY - 030 | 2678-A | 84 |
| ANDINO CT - 031 | 2911 | 87 |
| ANDLEMAN CT - 032 | 3482 | 86 |
| ANDRE LN - 033 | 3257-A | 0 |
| ANDRE LN - 033 | 3264-A | 0 |
| ANDREWS CT - 034 | 1581 | 35 |
| ANGELUS ST - 036 | 1323-A | 29 |
| ANGELUS ST - 036 | 1323-B | 12 |
| ANGELUS ST - 036 | 1324 | 33 |
| ANGELUS ST - 036 | 1326 | 46 |
| ANGELUS ST - 036 | 1327-A | 52 |
| ANGELUS CT - 035 | 288 | 0 |
| ANNHURST AVE - 037 | 2266 | 15 |
| ANNHURST AVE - 037 | 2267 | 12 |
| ANNHURST AVE - 037 | 2268 | 17 |
| ANNHURST AVE - 037 | 2269 | 48 |
| ANNING DR - 038 | 737 | 67 |
| ANNING DR - 038 | 738-A | 70 |
| APPLE BLOSSOM LN - 039 | 3131-A | 90 |
| APPLE BLOSSOM LN - 039 | 3133 | 87 |
| APPLE LN - 040 | 332 | 84 |
| APTOS DR - 041 | 3661-A | 79 |
| ARABIAN WY - 042 | 1230 | 89 |
| ARABIAN WY - 042 | 1231 | 84 |
| ARAKELIAN WY - 043 | 1204 | 88 |
| ARBOR WY - 044 | 670 | 0 |
| ARBOR WY - 044 | 671-A | 0 |
| ARBOR WY - 044 | 673 | 0 |
| ARBOR WY - 044 | 674 | 5 |
| ARBOR WY - 044 | 675 | 39 |
| ARCADIAN DR - 045 | 3517 | 87 |
| ARLINDA CT - 046 | 705 | 86 |
| ARLINGTON CT - 047 | 3249 | 53 |
| ARTHUR MACE DR - 048 | 2946-A | 93 |

| Street Name | Section ID | Current PC |
|----------------------|------------|------------|
| ARTISAN WY - 049 | 3498 | 87 |
| ASBURY CT - 050 | 2257 | 11 |
| ASH RD - 051 | 3388 | 84 |
| ASHBROOK LN - 052 | 2844 | 82 |
| ASHFORD DR - 053 | 3028-A | 88 |
| ASHLAND AVE - 054 | 2518 | 46 |
| ASHLAND CT - 055 | 2519 | 41 |
| ASHLEY CT - 056 | 731 | 67 |
| ASHTON CT - 057 | 1126 | 85 |
| ASPENWOOD DR - 058 | 1037-A | 52 |
| ASTI CT - 059 | 1116 | 46 |
| ATHERSTONE RD - 060 | 3374 | 81 |
| ATLANTA CT - 061 | 10 | 91 |
| AUGSBURG CT - 062 | 3770 | 52 |
| AUGUSTA PL - 063 | 1564 | 85 |
| AUTO MALL DR - 064 | 616 | 88 |
| AUTUMN MOON WY - 065 | 3615-A | 83 |
| AVATAR CT - 066 | 2909 | 78 |
| AVERY CT - 067 | 3171 | 30 |
| AZUSA CT - 068 | 2012 | 78 |
| B ST - 069 | 478-A | 33 |
| B ST - 069 | 479-A | 63 |
| B ST - 069 | 482 | 0 |
| BACKUS LN - 070 | 1741-A | 94 |
| BALL CT - 071 | 2555 | 17 |
| BARBARA WY - 072 | 1504 | 21 |
| BARDINI WY - 073 | 2913-A | 59 |
| BARDINI WY - 073 | 2915-A | 89 |
| BARNUM CT - 074 | 1158 | 84 |
| BATES WY - 076 | 2070 | 42 |
| BATES CT - 075 | 2071 | 42 |
| BAYLOR AVE - 077 | 2172-A | 11 |
| BAYWOOD LN - 078 | 60 | 53 |
| BAYWOOD LN - 078 | 61-A | 36 |
| BAYWOOD LN - 078 | 64-A | 80 |
| BEL AIR CT - 079 | 1686 | 0 |
| BEL AIR CT - 079 | 1687 | 18 |
| BELHAVEN PL - 080 | 707 | 41 |
| BELL ST - 081 | 1632-A | 48 |
| BELL ST - 081 | 1636-A | 62 |
| BELL ST - 081 | 1639 | 51 |
| BELLEVUE CT - 082 | 2868 | 87 |
| BENJAMIN WY - 083 | 1499-A | 44 |
| BENNINGTON AVE - 084 | 2718-A | 89 |
| BENNINGTON AVE - 084 | 2722-A | 40 |
| BENNINGTON AVE - 084 | 2724 | 76 |

| Street Name | Section ID | Current PCI |
|------------------------|------------|-------------|
| BEREA DR - 086 | 2047 | 71 |
| BEREA DR - 086 | 2048 | 74 |
| BEREA CT - 085 | 2049 | 52 |
| BERNELL AVE - 087 | 1330-A | 14 |
| BERNELL AVE - 087 | 1332-A | 47 |
| BERRY DR - 088 | 2021 | 73 |
| BESSEMER ST - 089 | 3788 | 48 |
| BETHANY AVE - 090 | 329 | 20 |
| BETHANY AVE - 090 | 330 | 14 |
| BETHPAGE ST - 091 | 2706-A | 83 |
| BILTMORE DR - 092 | 2578-A | 83 |
| BIRCHWOOD WY - 093 | 141-A | 33 |
| BITTERN WY - 094 | 3707-A | 74 |
| BLACK OAK ST - 095 | 3533-A | 87 |
| BLACKBURN CT - 096 | 3766 | 58 |
| BLEVINS CT - 097 | 1155 | 35 |
| BLEVINS WY - 098 | 1156 | 76 |
| BLOSSOM DR - 099 | 80-A | 64 |
| BLUE OAK CT - 100 | 3357-A | 85 |
| BLUEFIELD AVE - 101 | 2745 | 45 |
| BLUETHROAT DR - 102 | 3691-A | 66 |
| BLUSH CT - 103 | 1114 | 51 |
| BONITA AVE - 104 | 1704 | 82 |
| BONITA AVE - 104 | 1705 | 44 |
| BOSTON CT - 105 | 3732 | 82 |
| BOTHUN RD - 106 | 1750 | 27 |
| BOURANG WY - 107 | 3710 | 84 |
| BOXWOOD WY - 108 | 104-A | 53 |
| BRADLEY AVE - 109 | 3103-A | 92 |
| BRANDING IRON DR - 110 | 1045-A | 54 |
| BREDENBERG LN - 111 | 1238 | 75 |
| BRENDA WY - 112 | 2197-A | 33 |
| BRENT CT - 113 | 1064 | 70 |
| BREVARD LN - 114 | 3762 | 66 |
| BRIAN LN - 115 | 2509 | 31 |
| BRIDGEPORT CT - 116 | 2523 | 27 |
| BRIER RD - 117 | 1736-A | 83 |
| BRISTOL PARK CI - 118 | 806-A | 72 |
| BRISTOL PARK CI - 118 | 808-A | 75 |
| BRISTOL PARK CI - 118 | 811-A | 77 |
| BRONCO CT - 119 | 1061 | 60 |
| BROOKS CT - 120 | 2271 | 32 |
| BROOKSTONE DR - 121 | 2459-A | 90 |
| BROOKSTONE DR - 121 | 2576-A | 84 |
| BRUCE LN - 122 | 2507 | 36 |
| BRYCE AVE - 123 | 1148 | 70 |

| Street Name | Section ID | Current PCI |
|----------------------|------------|-------------|
| BUCKNELL ST - 124 | 2275 | 70 |
| BUCKSKIN WY - 125 | 1209-A | 82 |
| BURGENLAND AVE - 126 | 2728 | 56 |
| BURMAN DR - 127 | 3106 | 88 |
| BURMAN DR - 127 | 3107-A | 79 |
| BURMAN DR - 127 | 3109 | 76 |
| BUTTE WY - 128 | 315 | 48 |
| BUTTON CT - 129 | 2923 | 61 |
| C ST - 130 | 472 | 0 |
| C ST - 130 | 473 | 0 |
| C ST - 130 | 474-A | 0 |
| CAHILL AVE - 131 | 1466 | 59 |
| CAHILL AVE - 131 | 1467 | 59 |
| CAHILL AVE - 131 | 1468 | 49 |
| CAHILL AVE - 131 | 1469 | 49 |
| CAJUN CT - 132 | 2471 | 66 |
| CALI LIN CT - 133 | 1200-A | 88 |
| CALIFORNIA AVE - 134 | 690 | 3 |
| CALIFORNIA AVE - 134 | 691-A | 38 |
| CALLISTO LN - 135 | 2893-A | 95 |
| CALLISTO LN - 135 | 2895 | 95 |
| CALLISTO LN - 135 | 2896 | 84 |
| CAMBRIDGE CT - 136 | 3276 | 57 |
| CAMELLIA ST - 137 | 1530-A | 23 |
| CAMPBELL WY - 138 | 2016 | 62 |
| CANDLESTICK CT - 139 | 2885 | 92 |
| CAPRICE DR - 140 | 3495-A | 86 |
| CAPURSO DR - 141 | 3061-A | 80 |
| CARLEEN CT - 142 | 1031 | 81 |
| CARLETON DR - 143 | 694 | 57 |
| CARLETON DR - 143 | 695 | 55 |
| CARLETON DR - 143 | 696 | 41 |
| CARMICHAEL WY - 144 | 2341-A | 62 |
| CARMICHAEL WY - 144 | 2343 | 33 |
| CARMICHAEL WY - 144 | 2344-A | 88 |
| CARNEGIE ST - 145 | 3789 | 41 |
| CAROLYN DR - 146 | 2199 | 0 |
| CARRIAGE CT - 147 | 925 | 59 |
| CARRIGAN ST - 148 | 1511 | 18 |
| CARRIGAN ST - 148 | 1512 | 18 |
| CARROUSEL CT - 149 | 1166 | 67 |
| CASE WY - 150 | 2516-A | 22 |
| CASEY RAY CT - 151 | 3598 | 77 |
| CASTILE CT - 152 | 2733 | 65 |
| CASTILE UN - 153 | 2734 | 71 |
| CASTLEVIEW DR - 154 | 771 | 89 |
| | | |

| Street Name | Section ID | Current PCI |
|--------------------------|------------|-------------|
| CASTLEVIEW DR - 154 | 772 | 72 |
| CASTLEVIEW DR - 154 | 773-A | 79 |
| CASTLEVIEW DR - 154 | 777-A | 66 |
| CASTLEVIEW DR - 154 | 780 | 68 |
| CASTOR ST - 155 | 512-A | 8 |
| CASTOR ST - 155 | 515-A | 16 |
| CASUAL LN - 156 | 3477-A | 88 |
| CEDAR RIDGE DR - 157 | 3111-A | 84 |
| CHAKKAR ESTATES DR - 158 | 1022-A | 75 |
| CHANDLER DR - 159 | 2685-A | 83 |
| CHARLES PL - 160 | 1517 | 10 |
| CHATSWORTH CT - 161 | 804 | 65 |
| CHELSEA PL - 162 | 1040 | 66 |
| CHERISH CT - 163 | 3568-A | 84 |
| CHEROKEE CT - 164 | 1056 | 64 |
| CHERRY BLOSSOM LN - 165 | 2929 | 88 |
| CHERRY BLOSSOM LN - 165 | 2930-A | 88 |
| CHERRY BLOSSOM LN - 165 | 2932-A | 88 |
| CHESTNUT ST - 166 | 1373 | 9 |
| CHESTNUT ST - 166 | 1374-A | 62 |
| CHESTNUT ST - 166 | 1376-A | 54 |
| CHESTNUT ST - 166 | 1932 | 13 |
| CHRIS LN - 167 | 1734 | 90 |
| CHRISTINE WY - 168 | 686 | 50 |
| CIRCUS CT - 169 | 1179 | 85 |
| CLARA DR - 170 | 677-A | 47 |
| CLARK ST - 171 | 324 | 57 |
| CLARK ST - 171 | 325 | 33 |
| CLEMSON CT - 172 | 2255 | 37 |
| CLIFFORD AVE - 173 | 559 | 43 |
| CLIFFORD AVE - 173 | 560-A | 76 |
| CLIFFORD AVE - 173 | 560-B | 0 |
| CLINTON RD - 174 | 592 | 30 |
| CLOTILDE CT - 175 | 1160 | 77 |
| CLOVER DR - 176 | 77-A | 45 |
| CODY CT - 177 | 1072 | 52 |
| COLBY AVE - 178 | 2185 | 53 |
| COLE AVE - 179 | 3223 | 61 |
| COLLEGEVIEW DR - 180 | 3449-A | 78 |
| COLORADO AVE - 181 | 1641-A | 0 |
| COLORADO AVE - 181 | 1645-A | 37 |
| COLORADO AVE - 181 | 1891 | 89 |
| COLORADO AVE - 181 | 1892-A | 89 |
| COLORADO AVE - 181 | 1894 | 88 |
| COLORADO AVE - 181 | 1895 | 80 |
| COLORADO AVE - 181 | 1896-A | 62 |

| Street Name | Section ID | Current PC |
|---|----------------|------------|
| COLORADO AVE - 181 | 1899 | 42 |
| COLORADO AVE - 181 | 1900 | 76 |
| COLORADO AVE - 181 | 1901 | 0 |
| COLORADO AVE - 181 | 1902-A | 57 |
| COLORADO AVE - 181 | 1907-A | 68 |
| COLORADO AVE - 181 | 1911-A | 42 |
| COLORADO AVE - 181 | 1913 | 61 |
| COLORADO AVE - 181 | 1914-A | 38 |
| COLORADO AVE - 181 | 1914-B | 78 |
| COLORADO AVE - 181 | 1914-C | 38 |
| COLORADO AVE - 181 | 1915 | 38 |
| COLORADO AVE - 181 | 1916 | 80 |
| COLORADO AVE - 181 | 1917 | 80 |
| COLORADO AVE - 181 | 1918-A | 83 |
| COLORADO AVE - 181 | 1920 | 79 |
| COLORADO AVE - 181 | 1921 | 79 |
| COLUMBIA ST - 182 | 492-A | 18 |
| COLUMBIA ST - 182 | 495 | 61 |
| COLUMBIA ST - 182 | 496-A | 39 |
| COLUMBIA ST - 182 | 498 | 75 |
| COLUMBIA ST - 182 | 499-A | 48 |
| COMMERCE WY - 183 | 581 | 1 |
| COOPER AVE - 184 | 1461 | 51 |
| COOPER AVE - 184 | 1462 | 57 |
| COOPER AVE - 184 | 1463-A | 77 |
| CORELLO ST - 185 | 1492-A | 15 |
| CORELLO ST - 185 | 1494-A | 26 |
| CORI CT - 186 | 2656 | 36 |
| CORNELL DR - 187 | 3164-A | 50 |
| CORTA VISTA ST - 188 | 2142 | 9 |
| COTTONWOOD ST - 189 | 427-A | 32 |
| COUNTRYSIDE DR - 192 | 1001-A | 84 |
| COUNTRYSIDE DR - 192 | 1005 | 80 |
| COUNTRYSIDE DR - 192 | 1006 | 74 |
| COUNTRYSIDE DR - 192 | 1007-A | 52 |
| COUNTRYSIDE DR - 192 | 1008 | 77 |
| COUNTRYSIDE DR - 192 | 1009 | 65 |
| COUNTRYSIDE DR - 192 | 1010 | 68 |
| COUNTRYSIDE DR - 192 | 1011-A | 50 |
| COUNTRY WALK LN - 191 COUNTRY LN - 190 | 2596-A | 89 41 |
| CRAIG CT - 193 | 699-A 2492 | 30 |
| CRANE AVE - 194 | 2492 1653-A | 30 49 |
| CRANE AVE - 194 | 1658 | 49 48 |
| CRANE AVE - 194 | 1659 | 79 |
| CREDENCE CT - 195 | 1035 | 75 77 |
| CHEDENCE CT 133 | 1000 | , , |

| Street Name | Section ID | Current PCI |
|----------------------|------------|-------------|
| CRIMSON WY - 196 | 3494 | 86 |
| CROSSBILL WY - 197 | 3697-A | 64 |
| CROWELL RD - 198 | 3280 | 56 |
| CROWELL RD - 198 | 3281-A | 41 |
| CROWELL RD - 198 | 3284-A | 38 |
| CROWELL RD - 198 | 3287-A | 47 |
| CROWELL RD - 198 | 3289-A | 50 |
| CROWELL RD - 198 | 3292-A | 85 |
| CROWELL RD - 198 | 3296-A | 84 |
| CROWLEY DR - 199 | 3072 | 80 |
| CRUSHER AVE - 200 | 1246-A | 80 |
| CRYSTAL CT - 201 | 769 | 85 |
| CUMBERLAND DR - 202 | 2187-A | 54 |
| CURT CT - 203 | 3232 | 58 |
| D ST - 204 | 465-A | 0 |
| D ST - 204 | 468 | 0 |
| D ST - 204 | 469 | 12 |
| DAFFODIL LN - 205 | 1756 | 17 |
| DALARNA CT - 206 | 3764 | 56 |
| DALARNA WY - 207 | 3775-A | 56 |
| DANCER WY - 208 | 2629-A | 88 |
| DANCER WY - 208 | 2633-A | 88 |
| DANCER WY - 208 | 2638-A | 94 |
| DANCER WY - 208 | 2642-A | 88 |
| DANNY AVE - 209 | 2066 | 32 |
| DAVIS ST - 210 | 506-A | 45 |
| DAWN WY - 211 | 2498 | 40 |
| DE LA MOTTE DR - 212 | 2712 | 83 |
| DE PAUW DR - 213 | 2097 | 19 |
| DEANNA CT - 214 | 2427 | 36 |
| DELAWARE CT - 215 | 703 | 81 |
| DELBON AVE - 216 | 2183 | 21 |
| DELIA CT - 217 | 3758 | 55 |
| DELS LN - 218 | 2662 | 0 |
| DELS LN - 218 | 2663 | 78 |
| DELS LN - 218 | 2664-A | 0 |
| DELS LN - 218 | 2667-A | 0 |
| DELS LN - 218 | 2669-A | 0 |
| DELS LN - 218 | 2674 | 25 |
| DELS LN - 218 | 2675 | 40 |
| DELTA CT - 219 | 2549 | 38 |
| DEMIE CT - 220 | 3059 | 86 |
| DESTINY DR - 221 | 2889-A | 95 |
| DESTINY DR - 221 | 2891 | 94 |
| DEWAR LN - 222 | 3638-A | 84 |
| DIANNE DR - 223 | 618 | 75 |
| | | |

| DIANNE DR - 223 | 619 | 35 |
|----------------------------|-----------|----|
| DIFANI PL - 224 | 1728 | 92 |
| DIVANIAN DR - 225 | 2004-A | 37 |
| DIVANIAN DR - 225 | 2004-B | 33 |
| DIVANIAN DR - 225 | 2004-C | 74 |
| DIVANIAN DR - 225 | 2005 | 40 |
| DOMINGO CT - 226 | 1122 | 81 |
| DONEGAL CT - 227 | 149 | 62 |
| DONNELLY PARK DR - 228 | 2104-A | 0 |
| DONOVAN WY - 229 | 3444-A | 85 |
| DOO CT - 230 | 2351 | 74 |
| DORAL WY - 231 | 2469 | 83 |
| DOW ST - 232 | 3270 | 38 |
| DOW ST - 232 | 3271 | 38 |
| DRAFT CT - 233 | 1233 | 88 |
| DREW AVE - 234 | 2079-A | 56 |
| DREXEL AVE - 235 | 2259 | 11 |
| DUKE CT - 236 | 2253 | 17 |
| DUQUESNE WY - 237 | 3774-A | 41 |
| E CANAL DR - 238 | 1936-A-EB | 75 |
| E CANAL DR - 238 | 1938-A-EB | 75 |
| E CANAL DR - 238 | 1940-EB | 75 |
| E CANAL DR - 238 | 1941-EB | 30 |
| E CANAL DR - 238 | 1942-A-EB | 66 |
| E CANAL DR - 238 | 1944-EB | 66 |
| E CANAL DR - 238 | 1945-EB | 65 |
| E CANAL DR - 238 | 1946-EB | 72 |
| E CANAL DR - 238 | 1947-EB | 69 |
| E CANAL DR - 238 | 1948-EB | 68 |
| E CANAL DR - 238 | 1949-A-EB | 74 |
| E CANAL DR - 238 | 1951-EB | 78 |
| E CANAL DR - 238 | 1952-EB | 78 |
| E CANAL DR - 238 | 1953-A-EB | 86 |
| E CANAL DR - 238 | 1956-A-WB | 73 |
| E CANAL DR - 238 | 1958-A-WB | 77 |
| E CANAL DR - 238 | 1960-A-WB | 80 |
| E CANAL DR - 238 | 1963-WB | 75 |
| E CANAL DR - 238 | 1964-A-WB | 78 |
| E CANAL DR - 238 | 1966-WB | 86 |
| E CANAL DR - 238 | 1967-WB | 83 |
| E CANAL DR - 238 | 1968-A-WB | 89 |
| E CANAL DR - 238 | 1970-A-WB | 75 |
| E CANAL DR - 238 | 1972-WB | 75 |
| E CHAMBERLAIN DR - 239 | 3746-A | 65 |
| E CHRISTOFFERSEN PKWY - 24 | | 70 |
| E CHRISTOFFERSEN PKWY - 24 | | 34 |
| | | |

| E CHRISTOFFERSEN PKWY - 24 | 2798-EB | 72 |
|--|----------------|----------|
| E CHRISTOFFERSEN PKWY - 24 | 2798-WB | 65 |
| E CHRISTOFFERSEN PKWY - 24 | 2799-A | 86 |
| E CHRISTOFFERSEN PKWY - 24 | 2801-A | 84 |
| E F ST - 241 | 421 | 0 |
| E F ST - 241 | 422-A | 78 |
| E F ST - 241 | 424-A | 69 |
| E GLENWOOD AVE - 242 | 41-A | 78 |
| E GLENWOOD AVE - 242 | 41-B | 8 |
| E GLENWOOD AVE - 242 | 42 | 35 |
| E GLENWOOD AVE - 242 | 43 | 78 |
| E GLENWOOD AVE - 242 | 44 | 0 |
| E GLENWOOD AVE - 242 | 45-A | 0 |
| E GLENWOOD AVE - 242 | 48 | 61 |
| E HAWKEYE AVE - 243 | 954 955-A | 89 |
| E HAWKEYE AVE - 243 E HAWKEYE AVE - 243 | 955-A 957-A | 0 91 |
| E HAWKEYE AVE - 243 | 957-A 961-A | 91 91 |
| E HAWKEYE AVE - 243 | 963 | 91 |
| E HAWKEYE AVE - 243 | 964 | 91 |
| E HAWKEYE AVE - 243 | 965 | 59 |
| E HAWKEYE AVE - 243 | 966-A | 63 |
| E HAWKEYE AVE - 243 | 968-A | 66 |
| E HAWKEYE AVE - 243 | 971-A | 81 |
| E HAWKEYE AVE - 243 | 975-A | 81 |
| E HAWKEYE AVE - 243 | 978 | 81 |
| E LINWOOD AVE - 244 | 25-A | 0 |
| E LINWOOD AVE - 244 | 28-A | 3 |
| E LINWOOD AVE - 244 | 31-A | 0 |
| E LINWOOD AVE - 244 | 33-A | 58 |
| E LINWOOD AVE - 244 | 35 | 16 |
| E LINWOOD AVE - 244 | 36 | 0 |
| E MAIN ST - 245 | 653 | 71 72 |
| E MAIN ST - 245 E MAIN ST - 245 | 654-A 658-A | 72 18 |
| E MAIN ST - 245 | 662 | 15 |
| E MAIN ST - 245 | 663 | 78 |
| E MAIN ST - 245 | 664 | 78 |
| E MAIN ST - 245 | 665 | 80 |
| E MAIN ST - 245 | 666 | 80 |
| E MAIN ST - 245 | 667-A | 80 |
| E MAIN ST - 245 | 669 | 80 |
| E MARSHALL ST - 246 | 1471-A | 8 |
| E MARSHALL ST - 246 | 1475 | 0 |
| E MARSHALL ST - 246 | 1476-A | 0 |
| E MARSHALL ST - 246 | 1478-A | 75 |

| E MARSHALL ST - 246 | 1480-A | 1 |
|-------------------------|--------|----|
| E MINNESOTA AVE - 247 | 2525 | 18 |
| E MINNESOTA AVE - 247 | 2526 | 0 |
| E MINNESOTA AVE - 247 | 2527-A | 35 |
| E MINNESOTA AVE - 247 | 2530 | 32 |
| E MONTE VISTA AVE - 248 | 2751-A | 87 |
| E MONTE VISTA AVE - 248 | 2753 | 87 |
| E MONTE VISTA AVE - 248 | 2754 | 86 |
| E MONTE VISTA AVE - 248 | 2755 | 87 |
| E MONTE VISTA AVE - 248 | 2756-A | 87 |
| E MONTE VISTA AVE - 248 | 2759-A | 87 |
| E OLIVE AVE - 249 | 367 | 67 |
| E OLIVE AVE - 249 | 368-A | 68 |
| E OLIVE AVE - 249 | 370 | 37 |
| E OLIVE AVE - 249 | 371 | 43 |
| E OLIVE AVE - 249 | 372 | 50 |
| E OLIVE AVE - 249 | 373 | 32 |
| E SPRINGER DR - 250 | 2805-A | 93 |
| E SPRINGER DR - 250 | 2809-A | 89 |
| E SPRINGER DR - 250 | 2815-A | 39 |
| E SPRINGER DR - 250 | 2820-A | 79 |
| E SPRINGER DR - 250 | 2822-A | 31 |
| E SYRACUSE AVE - 251 | 1689 | 77 |
| E TAYLOR RD - 252 | 1880 | 25 |
| E TAYLOR RD - 252 | 1881 | 0 |
| E TAYLOR RD - 252 | 1882-A | 72 |
| E TAYLOR RD - 252 | 1883 | 78 |
| E TUOLUMNE RD - 253 | 2353 | 0 |
| E TUOLUMNE RD - 253 | 2354 | 40 |
| E TUOLUMNE RD - 253 | 2355 | 86 |
| E TUOLUMNE RD - 253 | 2356-A | 80 |
| E TUOLUMNE RD - 253 | 2359-A | 89 |
| E TUOLUMNE RD - 253 | 2362 | 30 |
| E TUOLUMNE RD - 253 | 2363-A | 19 |
| E TUOLUMNE RD - 253 | 2366-A | 68 |
| E TUOLUMNE RD - 253 | 2366-B | 0 |
| E TUOLUMNE RD - 253 | 2367 | 0 |
| E TUOLUMNE RD - 253 | 2368-A | 0 |
| E TUOLUMNE RD - 253 | 2370 | 30 |
| E TUOLUMNE RD - 253 | 2371 | 0 |
| E TUOLUMNE RD - 253 | 2372 | 34 |
| E ZEERING RD - 254 | 2743 | 53 |
| E ZEERING RD - 254 | 2803 | 70 |
| EAGLEGLEN AVE - 255 | 100-A | 80 |
| EARLHAM DR - 256 | 2100 | 9 |
| EAST AVE - 257 | 1764-A | 28 |

| EAST AVE - 257 | 1766 | 7 |
|------------------------|--------|----|
| EAST AVE - 257 | 1767-A | 20 |
| EAST AVE - 257 | 1769-A | 0 |
| EAST AVE - 257 | 1773-A | 0 |
| EAST AVE - 257 | 1775 | 0 |
| EAST AVE - 257 | 827-A | 36 |
| EBES CT - 258 | 3082 | 82 |
| EDDO WY - 259 | 1103 | 79 |
| EDGEWATER DR - 260 | 1150-A | 65 |
| EDGEWOOD DR - 261 | 2466-A | 85 |
| EDWARD DR - 262 | 903-A | 75 |
| EDWARD DR - 262 | 905 | 71 |
| EL CAMINO DR - 263 | 884 | 1 |
| EL CAMINO DR - 263 | 886 | 12 |
| EL CAMINO DR - 263 | 887 | 20 |
| EL CAMINO DR - 263 | 888 | 26 |
| EL CAPITAN DR - 264 | 890 | 21 |
| EL CAPITAN DR - 264 | 891 | 20 |
| EL CAPITAN DR - 264 | 892 | 4 |
| EL CAPITAN DR - 264 | 893-A | 0 |
| EL CAPITAN DR - 264 | 897-A | 0 |
| EL DORADO WY - 265 | 923 | 1 |
| EL JACINTO CT - 266 | 917 | 40 |
| EL PASEO DR - 267 | 875-A | 22 |
| EL PASEO DR - 267 | 881-A | 6 |
| ELDERWOOD AVE - 268 | 2202-A | 61 |
| ELENA CT - 269 | 1583 | 26 |
| ELIZABETH WY - 270 | 2442-A | 94 |
| ELLERD DR - 271 | 12 | 58 |
| ELLESMERE CT - 272 | 796 | 82 |
| ELMCREST CT - 273 | 100071 | 76 |
| ELMWOOD CT - 274 | 57-A | 53 |
| ELON CT - 275 | 3116 | 73 |
| EMERALD WY - 276 | 929-A | 16 |
| EMILY ST - 277 | 447-A | 85 |
| EMPRESS LN - 278 | 3519-A | 85 |
| ENCLAVE DR - 279 | 2953-A | 95 |
| ENGLISH AVE - 280 | 112 | 79 |
| ENGLISH AVE - 280 | 113-A | 44 |
| ENGLISH AVE - 280 | 117-A | 47 |
| ENGLISH AVE - 280 | 120-A | 76 |
| ENTERTAINMENT WY - 281 | 999 | 83 |
| ERICK WY - 282 | 2200 | 25 |
| ERIN WY - 283 | 2440-A | 88 |
| ESCENA CT - 284 | 3135 | 86 |
| ESCONDIDO AVE - 285 | 2139 | 16 |
| | _100 | -0 |

| ESCONDIDO AVE - 285 | 2140 | 8 |
|-------------------------|-------------|----|
| ESPERANZA CT - 286 | 307 | 90 |
| ESTATES DR - 287 | 938 | 12 |
| ESTRELLA WY - 288 | 3019-A | 86 |
| ETHAN ALLEN LN - 290 | 3725-A | 79 |
| ETHAN ALLEN CT - 289 | 3727 | 82 |
| EUREKA DR - 291 | 127 | 71 |
| EVERGREEN LN - 292 | 3387 | 87 |
| EXETER LN - 293 | 2204 | 55 |
| EXPEDITION ST - 294 | 323 | 79 |
| EXPLORER WY - 295 | 3329-A | 91 |
| FAIRVALE CT - 296 | 1579 | 34 |
| FALCONGLEN CT - 298 | 102 | 80 |
| FALCON CREST WY - 297 | 2591 | 88 |
| FALCON CREST WY - 297 | 2592 | 88 |
| FALL CREEK CT - 299 | 2864 | 91 |
| FANTASY CT - 300 | 2925 | 88 |
| FARR ST - 301 | 509 | 0 |
| FARR ST - 301 | 510 | 39 |
| FARR ST - 301 | 511 | 19 |
| FEARLENE AVE - 302 | 122 | 81 |
| FEDERATION CT - 303 | 1248 | 86 |
| FENN CT - 304 | 2055 | 59 |
| FERNWOOD DR - 305 | 75-A | 66 |
| FERREIRA RANCH DR - 306 | 2850 | 85 |
| FERREIRA RANCH DR - 306 | 2856-A | 91 |
| FERREIRA RANCH DR - 306 | 2858-A | 86 |
| FILMORE WY - 307 | 3731 | 76 |
| FIRESIDE DR - 308 | 2608 | 88 |
| FIRESIDE DR - 308 | 2609 | 93 |
| FISK CT - 309 | 3118 | 72 |
| FLORENCE ST - 310 | 382 | 37 |
| FLORENCE ST - 310 | 383-A | 36 |
| FLORENCE ST - 310 | 386-A | 79 |
| FLORENCE ST - 310 | 388 | 63 |
| FLOWER ST - 311 | 1348-A | 9 |
| FLOWER ST - 311 | 1351 | 14 |
| FLOWER ST - 311 | 1352-A | 29 |
| FLOWER ST - 311 | 1356 | 13 |
| FLOWERGLEN AVE - 312 | 91-A | 80 |
| FOREST DR - 313 | 683 | 54 |
| FOSBERG RD - 314 | 3202-A | 79 |
| FOSBERG RD - 314 | 3206-A | 24 |
| FOSBERG RD - 314 | 3209-A | 0 |
| FOSBERG RD - 314 | 3214-A | 0 |
| FOUR SEASONS DR - 315 | 3643-A | 89 |
| 323 | _ 3 . 3 / 1 | |

| FOXTAIL CT - 316 | 720 | 68 |
|------------------------|------------|----------|
| FRAGO CT - 317 | 2482 | 48 |
| FRANCIS SCOTT WY - 318 | 3729 | 76 |
| FRANKS CT - 319 | 2418 | 77 |
| FRANSIL LN - 320 | 594-A | 78 |
| FRANSIL LN - 320 | 594-B | 86 |
| FRANSIL LN - 320 | 594-C | 78 |
| FREEDOM CT - 321 | 746 | 78 54 |
| FREITAS PARK - 323 | | |
| | 305 | 87 |
| FREITAS CT - 322 | 3101 | 79 |
| FRENCH CT - 324 | 3756 | 47 |
| FULKERTH RD - 325 | 982 E/B | 88 |
| FULKERTH RD - 325 | 982 W/B | 86 |
| FULKERTH RD - 325 | 987 E/B | 78 |
| FULKERTH RD - 325 | 987 W/B | 78 |
| FULKERTH RD - 325 | 989 E/B | 78 |
| FULKERTH RD - 325 | 989 W/B | 83 |
| FULKERTH RD - 325 | 990 | 80 |
| FULKERTH RD - 325 | 991 | 80 |
| FULKERTH RD - 325 | 992 E/B | 29 |
| FULKERTH RD - 325 | 992 W/B | 31 |
| FULKERTH RD - 325 | 993 | 80 |
| FULKERTH RD - 325 | 994 | 80 |
| FULLERTON DR - 326 | 3148-A | 28 |
| FULLERTON DR - 326 | 3152-A | 40 |
| FULLERTON DR - 326 | 3156-A | 43 |
| G ST - 327 | 460-A | 84 |
| GABRIEL ST - 328 | 317-A | 87 |
| GAIL AVE - 329 | 2505-A | 51 |
| GALLERY CT - 330 | 1162 | 82 |
| GARDEN LN - 333 | 2035 | 70 |
| GARDEN CT - 331 | 2036 | 71 |
| GARDEN GATE WY - 332 | 3410 | 84 |
| GARFIELD LN - 334 | 3730 | 79 |
| GARY ST - 335 | 3123 | 48 |
| GARZELLIS WY - 336 | 2462-A | 84 |
| GEER RD - 337 | 1403 | 26 |
| GEER RD - 337 | 1976 N/B | 75 |
| GEER RD - 337 | 1976 S/B | 25 |
| GEER RD - 337 | 1977 N/B | 0 |
| GEER RD - 337 | 1977 S/B | 10 |
| GEER RD - 337 | 1978-A N/B | 56 |
| GEER RD - 337 | 1978-A S/B | 36 |
| GEER RD - 337 | 1982-A N/B | 15 |
| GEER RD - 337 | 1982-A S/B | 35 |
| GEER RD - 337 | 1984-A N/B | 16 |
| | | |

| GEER RD - 337 | 1984-A S/B | 28 |
|----------------------|------------|----|
| GEER RD - 337 | 1986-A N/B | 56 |
| GEER RD - 337 | 1986-A S/B | 41 |
| GEER RD - 337 | 1988 | 39 |
| GEER RD - 337 | 1989 | 38 |
| GEER RD - 337 | 1990-A | 45 |
| GEER RD - 337 | 1993 | 65 |
| GEER RD - 337 | 1994-A | 81 |
| GEER RD - 337 | 1996-A | 81 |
| GEER RD - 337 | 1998-A | 81 |
| GEMSTONE WY - 338 | 2681 | 84 |
| GEORGETOWN AVE - 339 | 3240-A | 0 |
| GEORGETOWN AVE - 339 | 3244-A | 51 |
| GEORGETOWN AVE - 339 | 3246-A | 32 |
| GEORGIA WY - 340 | 2085-A | 40 |
| GERALD CT - 341 | 3176 | 90 |
| GETTYSBURG ST - 342 | 2544-A | 61 |
| GETTYSBURG ST - 342 | 2546-A | 17 |
| GIKAS LN - 343 | 3070 | 74 |
| GLASGOW ST - 344 | 309 | 26 |
| GLEN HAVEN CT - 345 | 2242 | 44 |
| GLENVILLE CT - 346 | 3184 | 36 |
| GLIMMER LN - 347 | 2969-A | 77 |
| GLORY ST - 348 | 3332 | 91 |
| GOLDEN OAK CT - 349 | 3362 | 84 |
| GOLF RD - 350 | 38-A | 23 |
| GOMES LN - 351 | 3253 | 55 |
| GRAND OAK CT - 352 | 3366-A | 83 |
| GRANDVIEW CI - 353 | 2194-A | 58 |
| GRANT AVE - 354 | 1383-A | 51 |
| GRANT AVE - 354 | 1385-A | 60 |
| GRAYWOLF CI - 355 | 727 | 73 |
| GREELEY CT - 356 | 2488 | 47 |
| GREENBORO ST - 357 | 2273 | 41 |
| GREENFIELD DR - 358 | 3511-A | 87 |
| GREENHOUSE WY - 360 | 3417 | 84 |
| GREENHILLS DR - 359 | 86-A | 72 |
| GREENWOOD LN - 361 | 79 | 32 |
| GRILLOS DR - 362 | 2870 | 81 |
| GUATAVITA DR - 363 | 931-A | 35 |
| H ST - 364 | 457-A | 85 |
| HAMILTON ST - 365 | 1661 | 48 |
| HAMILTON ST - 365 | 1662 | 43 |
| HAMMOND DR - 366 | 100736 | 72 |
| HAMMOND DR - 366 | 735-A | 30 |
| HAMPTON WY - 367 | 2017-A | 74 |

| HANOVER AVE - 368 | 2264-A | 17 |
|-------------------------|--------|----|
| HARTLEY LN - 369 | 131 | 65 |
| HARTVICKSON DR - 370 | 151 | 78 |
| HARTVICKSON DR - 370 | 152 | 77 |
| HARTWICK AVE - 371 | 3089-A | 78 |
| HARTWICK AVE - 371 | 3091-A | 67 |
| HARVEST DR - 372 | 2709-A | 83 |
| HARVEST PARK DR - 373 | 68-A | 77 |
| HAYES DR - 374 | 2514 | 72 |
| HAYFIELD CT - 375 | 2217 | 61 |
| HEARTLAND WY - 376 | 2917-A | 62 |
| HEATHERNOEL WY - 377 | 2568-A | 67 |
| HEATHERNOEL WY - 377 | 2573 | 82 |
| HEDSTROM RD - 378 | 2559-A | 0 |
| HEDSTROM RD - 378 | 2561-A | 0 |
| HEDSTROM RD - 378 | 2564-A | 40 |
| HEIRLOOM CT - 379 | 3321 | 84 |
| HELEN DR - 380 | 2651 | 79 |
| HENRY WY - 381 | 1104 | 79 |
| HEPPNER WY - 382 | 685 | 56 |
| HERITAGE WY - 383 | 3721-A | 41 |
| HERITAGE WY - 383 | 3724 | 73 |
| HIDDEN SPRINGS CT - 384 | 3630-A | 79 |
| HIGH ST - 385 | 1277-A | 78 |
| HIGH ST - 385 | 1280-A | 65 |
| HIGH ST - 385 | 1284 | 27 |
| HIGH ST - 385 | 1285 | 14 |
| HILDA CT - 386 | 2232 | 11 |
| HILLSDALE DR - 387 | 3190-A | 15 |
| HIRAM CT - 388 | 2073 | 36 |
| HOBBY CT - 389 | 2683 | 82 |
| HOMER WY - 390 | 1102 | 79 |
| HOMESTEAD WY - 391 | 3301-A | 85 |
| HONEYCREEPER DR - 392 | 3693-A | 57 |
| HOOD CT - 393 | 2749 | 3 |
| HOPE CT - 394 | 2089 | 60 |
| HORIZON CT - 395 | 3440 | 72 |
| HOTEL DR - 396 | 998 | 83 |
| HUGHES CT - 397 | 3226 | 47 |
| HUMBOLT CT - 398 | 2051 | 43 |
| HUMPHREY CT - 399 | 14 | 83 |
| HYSELL CT - 400 | 1029 | 72 |
| I ST - 401 | 444-A | 91 |
| IMAGES CT - 402 | 2887 | 93 |
| INDEPENDENCE DR - 403 | 781 | 73 |
| INDEPENDENCE DR - 403 | 782 | 74 |
| | | |

| INDUSTRIAL ROWE - 404 | | | |
|--|------------------------|---------|----|
| IRONWOOD DR - 406 ISAAC WY - 407 IVANHOE LN - 408 IVORY LN - 409 IVANHOE LN - 409 IVORY LN - 410 IVORY LN - 411 IVORY LN - 412 IVORY LN - 412 IVORY LN - 412 IVORY LN - 413 IVORY LN - 413 IVORY LN - 414 IVORY LN - 415 IVORY LN - 415 IVORY LN - 416 IVORY LN - 417 IVORY LN - 417 IVORY LN - 418 IVORY LN - 419 IVORY LN - 420 IVORY LN - 421 IVORY LN - 421 IVORY LN - 423 IVORY LN - 424 IVORY LN - 424 IVORY LN - 424 IVORY LN - 424 IVORY LN - 425 IVORY LN - 426 IVORY LN - 427 IVORY LN - 428 IVORY LN - 428 IVORY LN - 429 IVORY LN - 428 IVORY LN - 429 IVORY LN - 428 IVORY LN - 429 IVORY LN - 431 IVORY LN - 431 IVORY LN - 431 IVORY LN - 432 IVORY LN - 431 IVORY LN - 432 IVORY LN - 433 IVORY LN - 435 IVORY LN - 436 IVORY LN - 436 IVORY LN - 436 IVORY LN - 437 IVORY LN - 438 IVORY LN - 438 IVORY LN - 438 IVORY LN - 439 IVORY LN - 436 IVORY LN - 439 IVORY LN - 436 IVORY LN - 439 IVORY LN - 436 IVORY LN - 439 IVORY LN - 430 | INDUSTRIAL ROWE - 404 | 571 | 31 |
| ISAAC WY - 407 | INSPIRATION WY - 405 | 2308-A | 88 |
| IVANHOE LN - 408 IVORY LN - 409 IVORY LN - 409 IVORY LN - 409 JACKSON CT - 410 JACKSON CT - 410 JACKSON CT - 410 JACKSON CT - 411 JACQUELINELEE DR - 412 JACQUELINELEE DR - 414 JACQUELINELEE DR - 414 JACQUELINELEE DR - 414 JACQUELINELEE DR - 415 JACQUELINELEE DR - 415 JACQUELINELEE DR - 416 JACQUELINELEE DR - 416 JACQUELINELEE DR - 416 JACQUELINELEE DR - 417 JACQUELINELEE DR - 419 JACQUEL | IRONWOOD DR - 406 | 52 | 44 |
| IVORY LN - 409 IVORY LN - 409 IVORY LN - 409 IVORY LN - 409 IACKSON CT - 410 IACKSON CT - 411 IACKSON CT - 411 IACKSON CT - 412 IACKSON CT - 413 IACKSON CT - 413 IACKSON CT - 414 IACKSON CT - 413 IACKSON CT - 414 IACKSON CT - 414 IACKSON CT - 415 IACKSON CT - 414 IACKSON CT - 415 IACKSON CT - 414 IACKSON CT - 415 IACKSON CT - 415 IACKSON CT - 416 IACKSON CT - 416 IACKSON CT - 417 IACKSON CT - 417 IACKSON CT - 419 IACKSON CT - 421 IACKSON CT - 421 IACKSON CT - 421 IACKSON CT - 421 IACKSON CT - 422 IACKSON CT - 421 IACKSON CT - 421 IACKSON CT - 422 IACKSON CT - 423 IACKSON CT - 424 IACKSON CT - 425 IACKSON CT - 426 IACKSON CT - 427 IACKSON CT - 426 IACKSON CT - 427 IACKSON CT - 427 IACKSON CT - 428 IACKSON CT - 429 IACKSON CT - 426 IACKSON CT - 427 IACKSON CT - 427 IACKSON CT - 428 IACKSON CT - 432 IACKSON CT - 432 IACKSON CT - 433 IACKSON CT - 434 IACKSON CT - 435 IACKSON CT - 436 IACKSON CT - 437 IACKSON CT - 437 IACKSON CT - 438 IACKSON CT - 439 IACKSON CT - 438 IACKSON CT - 438 IACKSON CT - 438 IACKSON CT - 438 IACKSON CT - 439 IACKSON CT - 438 IACKSON CT - 439 IACKSON CT - 438 IACKSON CT - 439 IACKSON CT - 439 IACKSON CT - 438 IACKSON CT - 439 IACKSON CT - 438 IACKSON CT - 439 IACKSON CT - 438 IACKSON CT - 439 IACKSON CT - 430 IACKSON CT - 430 IACKSON CT - 430 IACKSON CT - 430 IACKSON CT - 4 | ISAAC WY - 407 | 590 | 79 |
| IVORY LN - 409 JACKSON CT - 410 JACKSON CT - 411 JACQUELINELEE DR - 411 JACQUELINELEE DR - 411 JAMES LN - 412 JAMIS LN - 412 JAMIS LN - 412 JAMIS LN - 413 JAMIS CT - 414 JAMIS CT - 414 JAMIS CT - 415 JESSICA ST - 416 JESSICA ST - 416 JOETT DR - 419 JOETT DR - 419 JOETT DR - 419 JOETT DR - 419 JORDAN AVE - 420 JORGE CT - 421 JORGE CT - 421 JULIAN ST - 424 JULIAN ST - 425 JUSTICE CT - 426 KALLAND CT - 427 KAREN WY - 428 KATELYN ST - 429 KATHERINE CT - 430 KAY CI - 432 KENNETH DR - 436 KENNOOD AVE - 438 KERN ST - 440 JU26 JU26 JU26 JU26 JU26 JU26 JU27 JU26 JU27 JU27 JU27 JU27 JU27 JU27 JU27 JU27 | IVANHOE LN - 408 | 2206 | 47 |
| JACKSON CT - 410 733 59 JACQUELINELEE DR - 411 2038-A 55 JAMES LN - 412 2511-A 56 JANIE CT - 413 3677 76 JASMINE CT - 414 3057 89 JEANNIE CT - 415 2557 69 JEFFERSON ST - 416 3593-A 84 JENSEN PL - 417 2075 37 JESSICA ST - 418 452-A 85 JOETT DR - 419 1128-A 64 JOETT DR - 419 1133-A 54 JOETT DR - 419 1137-A 63 JORDAN AVE - 420 311-A 46 JORDAN AVE - 420 311-A 46 JORDET DR - 421 3636 83 JOYNICHOLE DR - 422 2041 54 JULEP WY - 423 1259 79 JULIAN ST - 424 1361 42 JULIAN ST - 424 1363 37 JULIAN ST - 424 1363 37 JULIE AVE - 425 2067 52 JUSTICE CT - 426 748 72 KARLAND CT - 427 2902 63 KATIE WY - 428 687 41 KATELYN ST - 429 442 87 KATHERINE CT - 430 2433 93 KATIE WY - 431 1740 93 KAY CI - 432 2008-A 91 KENNETH DR - 436 900 0 KENNETH DR - 436 901 0 KENNETH DR - 436 900 0 KENNETH DR - 438 1701 75 KENWOOD AVE - 438 1703 79 KERLEY LN - 439 1236 42 KERN ST - 440 1426 7 | IVORY LN - 409 | 2603 | 88 |
| JACQUELINELEE DR - 411 JAMES LN - 412 JAMES LN - 412 JAMES LN - 412 JAMES LN - 413 JAMES CT - 413 JASMINE CT - 414 JASMINE CT - 415 JEANNIE CT - 415 JEANNIE CT - 415 JEFFERSON ST - 416 JEFFERSON ST - 416 JENSEN PL - 417 JESSICA ST - 418 JOETT DR - 419 JOETT DR - 419 JOETT DR - 419 JOETT DR - 419 JORDAN AVE - 420 JORDAN AVE - 420 JULEP WY - 423 JULEP WY - 423 JULIAN ST - 424 JULIAN ST - 426 KALLAND CT - 427 KAREN WY - 428 KATHERINE CT - 430 KAY CI - 432 KENNETH DR - 436 KENNETH DR - 436 FOR MARCH STAR STAR STAR STAR STAR STAR STAR STAR | IVORY LN - 409 | 2604 | 95 |
| JAMES LN - 412 2511-A 56 JANIE CT - 413 3677 76 JASMINE CT - 414 3057 89 JEANNIE CT - 415 2557 69 JEFFERSON ST - 416 3593-A 84 JENSEN PL - 417 2075 37 JESSICA ST - 418 452-A 85 JOETT DR - 419 1128-A 64 JOETT DR - 419 1133-A 54 JOETT DR - 419 1137-A 63 JORDAN AVE - 420 311-A 46 JORGE CT - 421 3636 83 JOYNICHOLE DR - 422 2041 54 JULIAN ST - 424 1361 42 JULIAN ST - 424 1361 42 JULIAN ST - 424 1363 37 JULIE AVE - 425 2067 52 JUSTICE CT - 426 748 72 KALLAND CT - 427 2902 63 KAREN WY - 428 687 41 KATELYN ST - 429 442 87 KATHERINE CT - 430 2433 93 KAY CI - 432 2008-A 91 KEENE CT - 435 2091 49 KELLOGG AVE - 434 2658-A 38 KENDRA CT - 435 2473 72 KENNETH DR - 436 900 0 KENNETH DR - 436 901 0 KENSINGTON CT - 437 1558-A 87 KENWOOD AVE - 438 1702 74 KENWOOD AVE - 438 1703 79 KERLEY LN - 439 1236 42 KERN ST - 440 1426 7 | JACKSON CT - 410 | 733 | 59 |
| JANIE CT - 413 3677 76 JASMINE CT - 414 3057 89 JEANNIE CT - 415 2557 69 JEFFERSON ST - 416 3593-A 84 JENSEN PL - 417 2075 37 JESSICA ST - 418 452-A 85 JOETT DR - 419 1128-A 64 JOETT DR - 419 1137-A 63 JORDAN AVE - 420 311-A 46 JORGE CT - 421 3636 83 JOYNICHOLE DR - 422 2041 54 JULIAN ST - 424 1361 42 JULIAN ST - 424 1363 37 JULIE AVE - 425 2067 52 JUSTICE CT - 426 748 72 KAREN WY - 428 687 41 KATELYN ST - 429 442 87 KATHERINE CT - 430 2433 93 KATIE WY - 431 1740 93 KEENE CT - 435 2091 49 KENNETH DR - 436 900 0 KENNIGTON CT - 437 1558-A 87 KENWOOD AVE - 438 1703 79 KERNEY IN - 439 1236 42 KERN WOOD AVE - 438 1703 79 KERNEY IN - 439 1236 42 KERN ST - 440 1426 7 | JACQUELINELEE DR - 411 | 2038-A | 55 |
| JASMINE CT - 414 3057 89 JEANNIE CT - 415 2557 69 JEFFERSON ST - 416 3593-A 84 JENSEN PL - 417 2075 37 JESSICA ST - 418 452-A 85 JOETT DR - 419 1128-A 64 JOETT DR - 419 1133-A 54 JOETT DR - 419 1137-A 63 JORDAN AVE - 420 311-A 46 JORGE CT - 421 3636 83 JOYNICHOLE DR - 422 2041 54 JULIAN ST - 424 1361 42 JULIAN ST - 424 1361 42 JULIAN ST - 424 1363 37 JULIE AVE - 425 2067 52 JUSTICE CT - 426 748 72 KAREN WY - 428 687 41 KATELYN ST - 429 442 87 KATHERINE CT - 430 2433 93 KATIE WY - 431 1740 93 KAY CI - 432 2008-A 91 KENNETH DR - 436 900 0 KENNETH DR - 436 901 0 KENNOOD AVE - 438 1703 79 KERNWOOD AVE - 438 1703 79 KERLEY LN - 439 1236 42 KERN ST - 440 1426 7 | JAMES LN - 412 | 2511-A | 56 |
| JEANNIE CT - 415 JEFFERSON ST - 416 JEFFERSON ST - 416 JENSEN PL - 417 JESSICA ST - 418 JOETT DR - 419 JORDAN AVE - 420 JORDAN AVE - 420 JULIEP WY - 423 JULIEP WY - 423 JULIAN ST - 424 JULIAN ST - 424 JULIE AVE - 425 JUSTICE CT - 426 KALLAND CT - 427 KAREN WY - 428 KATELYN ST - 429 KATHERINE CT - 430 KAY CI - 432 KENNETH DR - 436 KENNETH DR - 436 KENNOOD AVE - 438 KENWOOD AVE - 438 KENWOOD AVE - 438 KENNOOD AVE - 438 KENNOOD AVE - 438 KENNOOD AVE - 438 KENNOOD AVE - 439 KERLEY LN - 439 KERN ST - 440 1128-A 84 452-A 85 JU128-A 84 452-A 85 JU137-A 63 JOH128-A 46 JOH128-A 41 JOH128-A 41 JOH128-A 42 JULIAN A 46 JOH128-A 41 JOH128-A 41 JOH128-A 41 JOH128-A 42 JOH128-A 43 JOH128-A 44 JOH128-A 44 JOH128-A 44 JOH128-A 45 JOH128-A 45 JOH128-A 45 JOH128-A 45 JOH128-A 46 JOH128-A 46 JOH128-A 46 JOH128-A 41 JOH128-A 41 JOH128-A 42 JOH128-A 43 JOH128-A 43 JOH128-A 44 JOH128-A 45 JOH128-A 46 JOH128-A 46 JOH128-A 40 JOH128-A 40 JOH128-A 40 JOH128-A 41 JOH128-A 41 JOH128-A 42 JOH128-A 43 JOH128-A 43 JOH128-A 43 JOH128-A 43 JOH128-A 43 JOH128-A 44 JOH128-A 45 JOH128-A 40 JOH128-A 41 JOH128-A 41 JOH128-A 41 JOH128-A 42 JOH128-A 43 JOH128-A 43 JOH128-A 41 JOH128-A 41 JOH128-A 41 JOH128-A 42 JOH128-A 41 JOH128-A 41 JOH128-A 42 JOH128-A 41 JOH128-A 42 JOH128-A 41 JOH128-A 41 JOH128-A 42 JOH128-A 41 JOH128-A 42 JOH128-A 41 JOH128-A 42 JOH128-A JOH128-A 41 JOH128-A 41 JOH128-A 41 JOH128-A 42 JOH128-A JOH128-A 41 JOH128-A 41 JOH128-A JOH128-A 41 JOH128-A JOH128-A JOH128-A JOH128-A JOH | JANIE CT - 413 | 3677 | 76 |
| JEFFERSON ST - 416 JENSEN PL - 417 JESSICA ST - 418 JOETT DR - 419 JOETT DR - 419 JOETT DR - 419 JOETT DR - 419 JORDAN AVE - 420 JORDAN AVE - 420 JULIAN ST - 424 JULIAN ST - 424 JULIAN ST - 424 JULIAN ST - 424 JULIAN ST - 425 JUSTICE CT - 426 KALLAND CT - 427 KATHERINE CT - 430 KAY CI - 432 KENNETH DR - 436 KENWOOD AVE - 438 KENWOOD AVE - 438 KENWOOD AVE - 438 KERNWOOD AVE - 438 KERNWOOD AVE - 438 KERNWOOD AVE - 438 KERN WY - 439 KERLEY LN - 439 KERN ST - 440 LILIAN ST - 424 JULIAN ST - 426 RATION TO STAN STAN STAN STAN STAN STAN STAN STAN | JASMINE CT - 414 | 3057 | 89 |
| JENSEN PL - 417 JESSICA ST - 418 JOETT DR - 419 JORDAN AVE - 420 JORDAN AVE - 420 JORGE CT - 421 JORGE CT - 421 JULIAN ST - 424 JULIAN ST - 425 JUSTICE CT - 426 KALLAND CT - 427 KATLELYN ST - 429 KATHERINE CT - 430 KAY CI - 432 KEENE CT - 433 KEENE CT - 434 KEENE CT - 435 KENNETH DR - 436 MODE OF TOE OF TO | JEANNIE CT - 415 | 2557 | 69 |
| JESSICA ST - 418 JOETT DR - 419 JORDAN AVE - 420 JORDAN AVE - 420 JORGE CT - 421 JORGE CT - 421 JOYNICHOLE DR - 422 JULIEP WY - 423 JULIEP WY - 423 JULIAN ST - 424 JULIE AVE - 425 JUSTICE CT - 426 KALLAND CT - 427 KAREN WY - 428 KATELYN ST - 429 KATHERINE CT - 430 KAY CI - 432 KEENE CT - 433 KEENE CT - 433 KEENE CT - 434 KEENDRA CT - 435 KENNETH DR - 436 MENNETH DR - 436 MENNETH DR - 436 MENNETH DR - 438 KENWOOD AVE - 438 TOO KENNWOOD AVE - 438 TOO KERNWOOD AVE - 438 TOO KERNWOOD AVE - 438 TOO KERNWOOD AVE - 438 TOO KERN ST - 440 TABE 1128-A 64 452-A 46 452 464 475 476 476 477 476 477 477 | JEFFERSON ST - 416 | 3593-A | 84 |
| JOETT DR - 419 JORDAN AVE - 420 JORDAN AVE - 420 JORGE CT - 421 JORGE CT - 421 JULIEP WY - 423 JULIEP WY - 423 JULIAN ST - 424 JULIAN ST - 425 JUSTICE CT - 426 KALLAND CT - 427 KAREN WY - 428 KATELYN ST - 429 KATHERINE CT - 430 KAY CI - 432 KEENE CT - 433 KEENE CT - 435 KENDRA CT - 435 KENDRA CT - 436 KENNETH DR - 436 KENWOOD AVE - 438 KENWOOD AVE - 438 KENNET H 03 KERLEY LN - 439 KERN ST - 440 1133-A 54 J1133-A 54 J1137-A | JENSEN PL - 417 | 2075 | 37 |
| JOETT DR - 419 1133-A 54 JOETT DR - 419 1137-A 63 JORDAN AVE - 420 311-A 46 JORGE CT - 421 3636 83 JOYNICHOLE DR - 422 2041 54 JULEP WY - 423 1259 79 JULIAN ST - 424 1361 42 JULIAN ST - 424 1362-AA 36 JULIAN ST - 424 1363 37 JULIE AVE - 425 2067 52 JUSTICE CT - 426 748 72 KALLAND CT - 427 2902 63 KAREN WY - 428 687 41 KATELYN ST - 429 442 87 KATHERINE CT - 430 2433 93 KATIE WY - 431 1740 93 KAY CI - 432 2008-A 91 KEENE CT - 433 2091 49 KELLOGG AVE - 434 2658-A 38 KENDRA CT - 435 2473 72 KENNETH DR - 436 900 0 KENNETH DR - 436 901 0 KENSINGTON CT - 437 1558-A 87 KENWOOD AVE - 438 1701 75 KENWOOD AVE - 438 1702 74 KENWOOD AVE - 438 1703 79 KERLEY LN - 439 1236 42 KERN ST - 440 1426 7 | JESSICA ST - 418 | 452-A | 85 |
| JOETT DR - 419 JORDAN AVE - 420 JORDAN AVE - 421 JORGE CT - 421 JORGE CT - 421 JOYNICHOLE DR - 422 JULIEP WY - 423 JULIAN ST - 424 JULIAN ST - 425 JULIE AVE - 425 JUSTICE CT - 426 KALLAND CT - 427 KATELYN ST - 429 KATHERINE CT - 430 KAY CI - 432 KEENE CT - 433 KEENE CT - 434 KENDGG AVE - 434 KENNETH DR - 436 KENNETH DR - 436 KENWOOD AVE - 438 KENWOOD AVE - 438 KENWOOD AVE - 438 KENWOOD AVE - 438 KERNWOOD AVE - 438 KERNEY LN - 439 KERLEY LN - 439 LESS JOYNICHOL STAR ARE 1137-A 46 311-A 46 316 311-A 46 311-A 42 42 42 42 42 43 43 43 43 44 44 | JOETT DR - 419 | 1128-A | 64 |
| JORDAN AVE - 420 JORGE CT - 421 JORGE CT - 421 JOYNICHOLE DR - 422 JULIEP WY - 423 JULIEP WY - 423 JULIAN ST - 424 JULIAN ST - 425 JULIE AVE - 425 JUSTICE CT - 426 KALLAND CT - 427 KAREN WY - 428 KATELYN ST - 429 KATHERINE CT - 430 KAY CI - 432 KAY CI - 432 KEENE CT - 433 KEENE CT - 434 KELLOGG AVE - 434 KENDRA CT - 435 KENNETH DR - 436 MENNETH DR - 436 MENNETH DR - 436 MENNETH DR - 436 MENNETH DR - 438 MENWOOD AVE - 438 MENWOOD AVE - 438 MENWOOD AVE - 438 MENNEC T - 439 MERLEY LN - 449 MERLEY LN - 440 MERLEY LN - | JOETT DR - 419 | 1133-A | 54 |
| JORGE CT - 421 3636 83 JOYNICHOLE DR - 422 2041 54 JULEP WY - 423 1259 79 JULIAN ST - 424 1361 42 JULIAN ST - 424 1362-AA 36 JULIAN ST - 424 1363 37 JULIE AVE - 425 2067 52 JUSTICE CT - 426 748 72 KALLAND CT - 427 2902 63 KAREN WY - 428 687 41 KATELYN ST - 429 442 87 KATHERINE CT - 430 2433 93 KATIE WY - 431 1740 93 KAY CI - 432 2008-A 91 KEENE CT - 436 2091 49 KELLOGG AVE - 434 2658-A 38 KENDRA CT - 435 2473 72 KENNETH DR - 436 900 0 KENNETH DR - 436 901 0 KENSINGTON CT - 437 1558-A 87 KENWOOD AVE - 438 1701 75 KENWOOD AVE - 438 1702 74 KERNWOOD AVE - 438 1703 79 KERLEY LN - 439 1236 42 KERN ST - 440 1426 7 | JOETT DR - 419 | 1137-A | 63 |
| JOYNICHOLE DR - 422 2041 54 JULEP WY - 423 1259 79 JULIAN ST - 424 1361 42 JULIAN ST - 424 1362-AA 36 JULIAN ST - 424 1363 37 JULIE AVE - 425 2067 52 JUSTICE CT - 426 748 72 KALLAND CT - 427 2902 63 KAREN WY - 428 687 41 KATELYN ST - 429 442 87 KATHERINE CT - 430 2433 93 KATIE WY - 431 1740 93 KAY CI - 432 2008-A 91 KEENE CT - 433 2091 49 KELLOGG AVE - 434 2658-A 38 KENDRA CT - 435 2473 72 KENNETH DR - 436 900 0 KENNETH DR - 436 901 0 KENSINGTON CT - 437 1558-A 87 KENWOOD AVE - 438 1701 75 KENWOOD AVE - 438 1702 74 KENWOOD AVE - 438 1703 79 KERLEY LN - 439 1236 42 KERN ST - 440 1426 7 | JORDAN AVE - 420 | 311-A | 46 |
| JULEP WY - 423 JULIAN ST - 424 JULIE AVE - 425 JUSTICE CT - 426 KALLAND CT - 427 KAREN WY - 428 KATELYN ST - 429 KATHERINE CT - 430 KAY CI - 432 KEENE CT - 433 KELLOGG AVE - 434 KENDRA CT - 435 KENNETH DR - 436 KENWOOD AVE - 438 KENWOOD AVE - 438 KENWOOD AVE - 438 KERN ST - 440 1259 79 79 79 JULIAN ST - 424 1363 37 JOE 68 72 KAREN WY - 425 687 41 41 42 87 KATELYN ST - 429 442 87 KATHERINE CT - 430 2433 93 KATIE WY - 431 1740 93 KAY CI - 432 2008-A 91 49 KELLOGG AVE - 434 2658-A 38 KENDRA CT - 435 72 KENNETH DR - 436 900 0 KENNINGTON CT - 437 KENWOOD AVE - 438 1701 75 KENWOOD AVE - 438 1703 79 KERLEY LN - 439 1236 42 KERN ST - 440 1426 7 | JORGE CT - 421 | 3636 | 83 |
| JULIAN ST - 424 JULIE AVE - 425 JUSTICE CT - 426 KALLAND CT - 427 KAREN WY - 428 KATELYN ST - 429 KATHERINE CT - 430 KAY CI - 432 KENE CT - 433 KENDRA CT - 434 KENDRA CT - 435 KENNETH DR - 436 KENWOOD AVE - 438 KENWOOD AVE - 438 KENWOOD AVE - 438 KERNEY - 439 KERLEY LN - 439 KERNEY - 430 KERNEY - 431 KENNETH DR - 436 KENWOOD AVE - 438 KERLEY LN - 439 KERLEY LN - 439 KERLEY LN - 439 KERN ST - 440 1426 7 | JOYNICHOLE DR - 422 | 2041 | 54 |
| JULIAN ST - 424 JULIAN ST - 424 JULIE AVE - 425 JUSTICE CT - 426 KALLAND CT - 427 KAREN WY - 428 KATELYN ST - 429 KATHERINE CT - 430 KAY CI - 432 KEENE CT - 433 KEENDRA CT - 434 KENDRA CT - 435 KENNETH DR - 436 KENWOOD AVE - 438 KENWOOD AVE - 438 KENWOOD AVE - 438 KERN ST - 440 1363 37 JULIE AVE - 425 2067 52 JUSTICE CT - 426 748 72 RAW 72 RAW 72 RAW 73 RAY 74 87 87 87 87 87 87 87 87 87 | JULEP WY - 423 | 1259 | 79 |
| JULIAN ST - 424 JULIE AVE - 425 JUSTICE CT - 426 KALLAND CT - 427 KALLAND CT - 427 KATELYN ST - 429 KATELYN ST - 429 KATHERINE CT - 430 KAY CI - 432 KEENE CT - 434 KELLOGG AVE - 434 KENDRA CT - 435 KENNETH DR - 436 KENSINGTON CT - 438 KENWOOD AVE - 438 KENWOOD AVE - 438 KERNEY LN - 439 KERNEY LN - 430 KERNEY LN - 440 1426 7 | JULIAN ST - 424 | 1361 | 42 |
| JULIE AVE - 425 JUSTICE CT - 426 KALLAND CT - 427 KALLAND CT - 427 KAREN WY - 428 KATELYN ST - 429 KATHERINE CT - 430 KAY CI - 432 KEENE CT - 433 KELLOGG AVE - 434 KENDRA CT - 436 KENNETH DR - 436 KENSINGTON CT - 438 KENWOOD AVE - 438 KENWOOD AVE - 438 KERNEY LN - 439 KERNEY LN - 439 KERNEY LN - 439 KERNEY - 439 KERNEY LN - 439 KERNEY - 436 KENWOOD AVE - 438 KENWOOD AVE - 438 KENWOOD AVE - 438 KERNEY LN - 439 KERNEY LN - 439 KERNEY LN - 439 KERNEY LN - 440 1426 7 | JULIAN ST - 424 | 1362-AA | 36 |
| JUSTICE CT - 426 748 72 KALLAND CT - 427 2902 63 KAREN WY - 428 687 41 KATELYN ST - 429 442 87 KATHERINE CT - 430 2433 93 KATIE WY - 431 1740 93 KAY CI - 432 2008-A 91 KEENE CT - 433 2091 49 KELLOGG AVE - 434 2658-A 38 KENDRA CT - 435 2473 72 KENNETH DR - 436 900 0 KENNETH DR - 436 901 0 KENSINGTON CT - 437 1558-A 87 KENWOOD AVE - 438 1701 75 KENWOOD AVE - 438 1702 74 KENWOOD AVE - 438 1703 79 KERLEY LN - 439 1236 42 KERN ST - 440 1426 7 | JULIAN ST - 424 | 1363 | 37 |
| KALLAND CT - 427 KAREN WY - 428 KATELYN ST - 429 KATHERINE CT - 430 KAY CI - 431 KEENE CT - 432 KEENE CT - 433 KELLOGG AVE - 434 KENDRA CT - 435 KENNETH DR - 436 KENSINGTON CT - 437 KENWOOD AVE - 438 KERLEY LN - 439 KERN ST - 440 1426 7 | JULIE AVE - 425 | 2067 | 52 |
| KAREN WY - 428 687 41 KATELYN ST - 429 442 87 KATHERINE CT - 430 2433 93 KATIE WY - 431 1740 93 KAY CI - 432 2008-A 91 KEENE CT - 433 2091 49 KELLOGG AVE - 434 2658-A 38 KENDRA CT - 435 2473 72 KENNETH DR - 436 900 0 KENNETH DR - 436 901 0 KENSINGTON CT - 437 1558-A 87 KENWOOD AVE - 438 1701 75 KENWOOD AVE - 438 1702 74 KENWOOD AVE - 438 1703 79 KERLEY LN - 439 1236 42 KERN ST - 440 1426 7 | JUSTICE CT - 426 | 748 | 72 |
| KATELYN ST - 429 442 87 KATHERINE CT - 430 2433 93 KATIE WY - 431 1740 93 KAY CI - 432 2008-A 91 KEENE CT - 433 2091 49 KELLOGG AVE - 434 2658-A 38 KENDRA CT - 435 2473 72 KENNETH DR - 436 900 0 KENNETH DR - 436 901 0 KENSINGTON CT - 437 1558-A 87 KENWOOD AVE - 438 1701 75 KENWOOD AVE - 438 1702 74 KENWOOD AVE - 438 1703 79 KERLEY LN - 439 1236 42 KERN ST - 440 1426 7 | KALLAND CT - 427 | 2902 | 63 |
| KATHERINE CT - 430 2433 93 KATIE WY - 431 1740 93 KAY CI - 432 2008-A 91 KEENE CT - 433 2091 49 KELLOGG AVE - 434 2658-A 38 KENDRA CT - 435 2473 72 KENNETH DR - 436 900 0 KENNETH DR - 436 901 0 KENSINGTON CT - 437 1558-A 87 KENWOOD AVE - 438 1701 75 KENWOOD AVE - 438 1702 74 KENWOOD AVE - 438 1703 79 KERLEY LN - 439 1236 42 KERN ST - 440 1426 7 | KAREN WY - 428 | 687 | 41 |
| KATIE WY - 431 1740 93 KAY CI - 432 2008-A 91 KEENE CT - 433 2091 49 KELLOGG AVE - 434 2658-A 38 KENDRA CT - 435 2473 72 KENNETH DR - 436 900 0 KENNETH DR - 436 901 0 KENSINGTON CT - 437 1558-A 87 KENWOOD AVE - 438 1701 75 KENWOOD AVE - 438 1702 74 KENWOOD AVE - 438 1703 79 KERLEY LN - 439 1236 42 KERN ST - 440 1426 7 | KATELYN ST - 429 | 442 | 87 |
| KAY CI - 432 2008-A 91 KEENE CT - 433 2091 49 KELLOGG AVE - 434 2658-A 38 KENDRA CT - 435 2473 72 KENNETH DR - 436 900 0 KENNETH DR - 436 901 0 KENSINGTON CT - 437 1558-A 87 KENWOOD AVE - 438 1701 75 KENWOOD AVE - 438 1702 74 KENWOOD AVE - 438 1703 79 KERLEY LN - 439 1236 42 KERN ST - 440 1426 7 | KATHERINE CT - 430 | 2433 | 93 |
| KEENE CT - 433 2091 49 KELLOGG AVE - 434 2658-A 38 KENDRA CT - 435 2473 72 KENNETH DR - 436 900 0 KENNETH DR - 436 901 0 KENSINGTON CT - 437 1558-A 87 KENWOOD AVE - 438 1701 75 KENWOOD AVE - 438 1702 74 KENWOOD AVE - 438 1703 79 KERLEY LN - 439 1236 42 KERN ST - 440 1426 7 | KATIE WY - 431 | 1740 | 93 |
| KELLOGG AVE - 434 2658-A 38 KENDRA CT - 435 2473 72 KENNETH DR - 436 900 0 KENNETH DR - 436 901 0 KENSINGTON CT - 437 1558-A 87 KENWOOD AVE - 438 1701 75 KENWOOD AVE - 438 1702 74 KENWOOD AVE - 438 1703 79 KERLEY LN - 439 1236 42 KERN ST - 440 1426 7 | KAY CI - 432 | 2008-A | 91 |
| KENDRA CT - 435 2473 72 KENNETH DR - 436 900 0 KENNETH DR - 436 901 0 KENSINGTON CT - 437 1558-A 87 KENWOOD AVE - 438 1701 75 KENWOOD AVE - 438 1702 74 KENWOOD AVE - 438 1703 79 KERLEY LN - 439 1236 42 KERN ST - 440 1426 7 | KEENE CT - 433 | 2091 | 49 |
| KENNETH DR - 436 900 0 KENNETH DR - 436 901 0 KENSINGTON CT - 437 1558-A 87 KENWOOD AVE - 438 1701 75 KENWOOD AVE - 438 1702 74 KENWOOD AVE - 438 1703 79 KERLEY LN - 439 1236 42 KERN ST - 440 1426 7 | KELLOGG AVE - 434 | 2658-A | 38 |
| KENNETH DR - 436 901 0 KENSINGTON CT - 437 1558-A 87 KENWOOD AVE - 438 1701 75 KENWOOD AVE - 438 1702 74 KENWOOD AVE - 438 1703 79 KERLEY LN - 439 1236 42 KERN ST - 440 1426 7 | KENDRA CT - 435 | 2473 | 72 |
| KENSINGTON CT - 437 1558-A 87 KENWOOD AVE - 438 1701 75 KENWOOD AVE - 438 1702 74 KENWOOD AVE - 438 1703 79 KERLEY LN - 439 1236 42 KERN ST - 440 1426 7 | KENNETH DR - 436 | 900 | 0 |
| KENWOOD AVE - 438 1701 75 KENWOOD AVE - 438 1702 74 KENWOOD AVE - 438 1703 79 KERLEY LN - 439 1236 42 KERN ST - 440 1426 7 | KENNETH DR - 436 | 901 | 0 |
| KENWOOD AVE - 438 1702 74 KENWOOD AVE - 438 1703 79 KERLEY LN - 439 1236 42 KERN ST - 440 1426 7 | KENSINGTON CT - 437 | 1558-A | 87 |
| KENWOOD AVE - 438 1703 79 KERLEY LN - 439 1236 42 KERN ST - 440 1426 7 | KENWOOD AVE - 438 | 1701 | 75 |
| KERLEY LN - 439 1236 42 KERN ST - 440 1426 7 | KENWOOD AVE - 438 | 1702 | 74 |
| KERN ST - 440 1426 7 | KENWOOD AVE - 438 | 1703 | 79 |
| | KERLEY LN - 439 | 1236 | 42 |
| KEVIN WY - 441 2481 51 | KERN ST - 440 | 1426 | 7 |
| | KEVIN WY - 441 | 2481 | 51 |

| | : | |
|------------------------|---------|----------|
| | | |
| KIMBERLY SHEA DR - 442 | 3080 | 73 |
| KINGS CT - 443 | 788 | 71 |
| KIRKES DR - 444 | 2840 | 82 |
| KIRKLAND CT - 445 | 2236 | 9 |
| KIRKSEY DR - 446 | 3447 | 83 |
| KNOXLEY DR - 447 | 1887-A | 88 |
| LA JUNTA CT - 448 | 2490 | 31 |
| LA LINDA CT - 449 | 879 | 2 |
| LA MANCHA PL - 450 | 2739 | 72 |
| LA PALOMA ST - 451 | 2714-A | 82 |
| LA ROSA CT - 452 | 915 | 52 |
| LA SALLE DR - 453 | 697 | 43 |
| LA SIESTA CT - 454 | 1488 | 22 |
| LA SOMBRA CT - 455 | 907 | 47 |
| LA SOMBRA CT - 455 | 908 | 26 |
| LA SOMBRA CT - 455 | 909 | 13 |
| LACY WY - 456 | 133-A | 57 |
| LAMAR CT - 457 | 2487 | 52 |
| LAMBERT WY - 458 | 1379-A | 48 |
| LANDER AVE - 459 | 394 N/B | 68 |
| | + | |
| LANDER AVE - 459 | 394 S/B | 65 40 |
| LANDER AVE - 459 | 399 N/B | 48 |
| LANDER AVE - 459 | 399 S/B | 48 |
| LANDER AVE - 459 | 403 N/B | 5 |
| LANDER AVE - 459 | 403 S/B | 0 |
| LANDER AVE - 459 | 409 | 48 |
| LANDER AVE - 459 | 410 | 50 |
| LANDER AVE - 459 | 411 | 38 |
| LANDER AVE - 459 | 412 N/B | 27 |
| LANDER AVE - 459 | 412 S/B | 69 |
| LANE ST - 460 | 537 | 0 |
| LANTANA WY - 461 | 1760 | 18 |
| LAPWING WY - 462 | 3713 | 58 |
| LARCHWOOD CT - 463 | 55 | 45 |
| LARKSPUR PL - 464 | 1758 | 18 |
| LAS DALIAS CT - 465 | 913 | 43 |
| LASITER LN - 466 | 573 | 55 |
| LAUREL WALK - 467 | 3411 | 91 |
| LAUREN CI - 468 | 1206-A | 85 |
| LAVON NEW LN - 469 | 169 | 62 |
| LAZARINE CT - 470 | 1124 | 80 |
| LEDWITH CT - 471 | 3234 | 41 |
| LEFFLER PL - 472 | 3063 | 82 |
| LEFFLER PL - 472 | 3064 | 81 |
| LEGACY LN - 473 | 3490 | 85 |
| LEW LN - 474 | 574 | 60 |
| | J, , | |

| LEWIS ST - 475 | 319 | 79 |
|---------------------------|--------|----|
| LEWIS ST - 475 | 320 | 46 |
| LEWIS ST - 475 | 321 | 32 |
| LEWIS ST - 475 | 322 | 79 |
| LEXINGTON AVE - 476 | 1398 | 61 |
| LEXINGTON AVE - 476 | 1399 | 50 |
| LEXINGTON AVE - 476 | 1400 | 0 |
| LEXINGTON AVE - 476 | 390 | 0 |
| LIAL CT - 477 | 1153 | 47 |
| LIBERTY SQUARE PKWY - 479 | 586-A | 82 |
| LIBERTY CT - 478 | 744 | 53 |
| LILY LN - 480 | 2702 | 83 |
| LIMESTONE RD - 481 | 3584-A | 84 |
| LINCOLN AVE - 482 | 1838-A | 0 |
| LINDA VISTA DR - 483 | 873 | 0 |
| LINDEN LN - 484 | 53 | 51 |
| LINFIELD CT - 485 | 2521 | 45 |
| LINN CT - 486 | 911 | 5 |
| LITTLE ST - 487 | 1720 | 33 |
| LOCH LOMOND CT - 488 | 2240 | 50 |
| LOCUST ST - 489 | 359 | 14 |
| LOCUST ST - 489 | 360 | 0 |
| LOCUST ST - 489 | 361 | 0 |
| LOCUST ST - 489 | 362 | 33 |
| LOGAN LN - 490 | 1142-A | 60 |
| LORI CT - 491 | 2234 | 39 |
| LOYOLA WY - 492 | 2248 | 36 |
| LOYOLA WY - 492 | 2249 | 4 |
| LOYOLA WY - 492 | 2250 | 3 |
| LUKAS ST - 493 | 463 | 85 |
| LYNBOROUGH CT - 494 | 760 | 70 |
| LYONS AVE - 495 | 1456-A | 39 |
| MACIE WY - 496 | 2956 | 88 |
| MADELYNNE CT - 497 | 2435 | 88 |
| MADISON LN - 498 | 3398 | 82 |
| MAE ST - 499 | 1318-A | 58 |
| MAE ST - 499 | 1319-A | 4 |
| MAGNOLIA DR - 500 | 3040-A | 96 |
| MAGNOLIA DR - 500 | 3042-A | 87 |
| MAJESTIC CT - 501 | 765 | 90 |
| MALLARD CT - 502 | 1068 | 76 |
| MANZANITA WY - 503 | 2611 | 94 |
| MANZANITA WY - 503 | 2612 | 95 |
| MAPLE ST - 504 | 327 | 77 |
| MARIE DR - 505 | 680-A | 53 |
| MARK CT - 506 | 1062 | 74 |

| MARKET ST - 507 | 1406-A | 77 |
|------------------------|--------|-----|
| MARLEE DR - 508 | 1496 | 13 |
| MARSHALL ST - 509 | 523 | 17 |
| MARSHALL ST - 509 | 524 | 0 |
| MARSHALL ST - 509 | 525-A | 24 |
| MARSTON CT - 510 | 2866 | 89 |
| MARTINEZ ST - 511 | 1338-A | 2 |
| MARYANN DR - 512 | 562 | 88 |
| MAYFAIRE DR - 513 | 1042-A | 74 |
| MC CORMICK ST - 514 | 3787 | 54 |
| MC KINLEY PL - 515 | 3753 | 65 |
| MC NEFF DR - 516 | 2480 | 34 |
| MCKENNA DR - 517 | 3454-B | 94 |
| MCKENNA DR - 517 | 3454-C | 90 |
| MCKENNA DR - 517 | 3458-A | 81 |
| MEADOWLARK DR - 518 | 1416-A | 0 |
| MEADOWMONT LN - 519 | 3633 | 79 |
| MEANDERING LN - 520 | 3412-A | 84 |
| MEANDERING LN - 520 | 3414-A | 84 |
| MEDEIROS RD - 521 | 3587-A | 91 |
| MELLO CT - 522 | 1175 | 83 |
| MEMORY LN - 523 | 2851-A | 82 |
| MEMORY LN - 523 | 2985 | 82 |
| MEMORY LN - 523 | 2987 | 82 |
| MENLO DR - 524 | 3168-A | 8 |
| MERCHANT LN - 525 | 3426-A | 82 |
| MERLIN DR - 526 | 2593-A | 95 |
| MERRITT ST - 527 | 1570-A | 0 |
| MERRITT ST - 527 | 1591-A | 48 |
| MERRITT ST - 527 | 1594 | 32 |
| MERRITT ST - 527 | 1595 | 8 |
| MESSENGER CT - 528 | 3760 | 55 |
| MICHAEL WY - 529 | 2421-A | 22 |
| MICHELLE LYNN CT - 530 | 3666-A | 82 |
| MIDSUMMER LN - 531 | 3419-A | 85 |
| MILANO WY - 533 | 3143 | 85 |
| MILANO CT - 532 | 3144 | 76 |
| MILES CT - 534 | 2093 | 64 |
| MILESTONE WY - 535 | 2600-A | 88 |
| MILHOUS ST - 536 | 154-A | 76 |
| MILL ST - 537 | 530 | 30 |
| MILL ST - 537 | 531 | 36 |
| MILL ST - 537 | 532 | 2 |
| MILLERTON WY - 538 | 3513 | 85 |
| MINARET AVE - 539 | 1706-A | 67 |
| MINARET AVE - 539 | 1700-A | 70 |
| | 1/10/1 | , 0 |

| MINERVA ST - 540 | 1777 | 10 |
|---------------------------|--------|----|
| MINERVA ST - 540 | 1778-A | 4 |
| MIRA FLORES DR - 541 | 862-A | 18 |
| MIRA FLORES DR - 541 | 866-A | 25 |
| MIRA FLORES DR - 541 | 871 | 16 |
| MIRAGE DR - 542 | 2883 | 92 |
| MISSION ST - 543 | 1528 | 22 |
| MITCHELL AVE - 544 | 1695-A | 78 |
| MITCHELL AVE - 544 | 1695-B | 18 |
| MITCHELL AVE - 544 | 1696 | 53 |
| MITCHELL AVE - 544 | 1803 | 28 |
| MITCHELL AVE - 544 | 1804-A | 39 |
| MITCHELL AVE - 544 | 2208-A | 50 |
| MONARCH CT - 545 | 2842 | 87 |
| MONOGRAM CT - 546 | 3500-A | 87 |
| MONOGRAM CT - 546 | 3503 | 79 |
| MONROE AVE - 547 | 1793 | 77 |
| MONROE AVE - 547 | 1794-A | 5 |
| MONTANA AVE - 548 | 295 | 0 |
| MONTANA AVE - 548 | 296 | 52 |
| MONTANA AVE - 548 | 297 | 0 |
| MONTANA AVE - 548 | 298 | 67 |
| MONTANA AVE - 548 | 299-A | 0 |
| MONTANA AVE - 548 | 301-A | 81 |
| MONTANA AVE - 548 | 303 | 10 |
| MONTARA DR - 549 | 3564-A | 84 |
| MONTREUX WY - 550 | 2464 | 84 |
| MOON ROSE CT - 551 | 3567 | 84 |
| MOONBEAM WY - 552 | 2615-A | 95 |
| MOONBEAM WY - 552 | 2624-A | 88 |
| MOONBEAM WY - 552 | 2960 | 95 |
| MOONBEAM WY - 552 | 2961-A | 94 |
| MOONBEAM WY - 552 | 2963-A | 88 |
| MOONBEAM WY - 552 | 2965-A | 95 |
| MOONEYHAM CT - 553 | 1561-A | 87 |
| MORNING DEW CT - 554 | 3609 | 83 |
| MOTIF CT - 555 | 3548 | 85 |
| MOUNTAIN VIEW RD - 557 | 2781 | 84 |
| MOUNTAIN VIEW RD - 557 | 2782 | 81 |
| MOUNTAIN VIEW RD - 557 | 2783 | 81 |
| MOUNTAIN VIEW RD - 557 | 3369-A | 84 |
| MOUNTAIN SPRINGS DR - 556 | 3505-A | 87 |
| MULBERRY DR - 558 | 2695-A | 83 |
| MULBERRY DR - 558 | 2697-A | 83 |
| MUMMS WY - 559 | 1107 | 56 |
| MURPHY DR - 560 | 859-A | 6 |
| | | |

| AUUDDAY CT. ECA | 2062 | 27 |
|--------------------------|--------------------|----|
| MURRAY ST - 561 | 2063 | 37 |
| MURRAY ST - 561 | 2064 | 38 |
| MUSTANG CT - 562 | 1058 | 71 |
| MYERS WY - 563 | 1502 | 37 |
| MYRTLE ST - 564 | 1597 | 0 |
| MYRTLE ST - 564 | 1598 | 33 |
| MYRTLE ST - 564 | 1599-A | 38 |
| N 1ST ST - 565 | 1410 | 73 |
| N 1ST ST - 565 | 1411 | 66 |
| N 1ST ST - 565 | 1412-A | 32 |
| N BEECH ST - 566 | 348 | 17 |
| N BEECH ST - 566 | 349 | 16 |
| N BEECH ST - 566 | 350 | 0 |
| N BEECH ST - 566 | 351 | 15 |
| N BERKELEY AVE - 567 | 1821-A | 64 |
| N BERKELEY AVE - 567 | 2277 | 78 |
| N BERKELEY AVE - 567 | 2278-A | 10 |
| N BERKELEY AVE - 567 | 2280 | 0 |
| N BERKELEY AVE - 567 | 2281-A | 30 |
| N BERKELEY AVE - 567 | 2281-A 2282 N/B | 5 |
| | | |
| N BERKELEY AVE - 567 | 2282 S/B | 0 |
| N BERKELEY AVE - 567 | 2283 | 12 |
| N BERKELEY AVE - 567 | 2284 | 53 |
| N BERKELEY AVE - 567 | 2285-A | 42 |
| N BERKELEY AVE - 567 | 2287-A | 45 |
| N BERKELEY AVE - 567 | 2289-A | 38 |
| N BERKELEY AVE - 567 | 2291-A | 45 |
| N BERKELEY AVE - 567 | 2294-A | 71 |
| N BERKELEY AVE - 567 | 2297-A | 78 |
| N BERKELEY AVE - 567 | 2299 | 85 |
| N BERKELEY AVE - 567 | 2300-A | 85 |
| N BROADWAY AVE - 568 | 1437-A | 37 |
| N BROADWAY AVE - 568 | 1438-A | 34 |
| N BROADWAY AVE - 568 | 1441-A | 32 |
| N BROADWAY AVE - 568 | 1444 | 79 |
| N BROADWAY AVE - 568 | 1445 | 77 |
| N CENTER ST - 569 | 1833 | 18 |
| N CENTER ST - 569 | 1834-A | 40 |
| N DAUBENBERGER RD - 570 | 815 | 62 |
| N DAUBENBERGER RD - 570 | 816-A | 81 |
| N DAUBENBERGER RD - 570 | 820 | 48 |
| N DAUBENBERGER RD - 570 | 821 | 0 |
| N DAUBENBERGER RD - 570 | 822 | 82 |
| N DAUBENBERGER RD - 570 | 823 | 82 |
| N DAUBENBERGER RD - 570 | 824-A | 72 |
| N DAUBENBERGER RD - 570 | 826 | 61 |
| IN DAODENDENGEN NO - 370 | 020 | 01 |

| N DENAIR AVE - 571 | 1808 | 20 |
|--|--------------------------|----------|
| N DENAIR AVE - 571 | 1809 | 7 |
| N DENAIR AVE - 571 | 1810 | 29 |
| N DENAIR AVE - 571 | 2161 | 0 |
| N DENAIR AVE - 571 | 2162 | 0 |
| N DENAIR AVE - 571 | 2163 | 0 |
| N DENAIR AVE - 571 | 2164-A | 39 |
| N DENAIR AVE - 571 | 2166-A | 23 |
| N FRONT ST - 572 | 1402 | 82 |
| N FRONT ST - 572 | 1431-A | 51 |
| N FRONT ST - 572 | 1433-A | 34 |
| N FRONT ST - 572 | 1435 | 37 |
| N GOLDEN STATE BLV - 573 | 1846-A | 16 |
| N GOLDEN STATE BLV - 573 | 1850 N/B | 0 |
| N GOLDEN STATE BLV - 573 | 1850 S/B | 35 |
| N GOLDEN STATE BLV - 573 | 1851 N/B | 15 |
| N GOLDEN STATE BLV - 573 | 1852 S/B | 21 |
| N GOLDEN STATE BLV - 573 | 1854-A N/B | 26 |
| N GOLDEN STATE BLV - 573 | 1854-A S/B | 32 |
| N GOLDEN STATE BLV - 573 | 1856 N/B | 86 |
| N GOLDEN STATE BLV - 573 | 1856 S/B | 86 |
| N GOLDEN STATE BLV - 573 | 1857 N/B-1 | 18 |
| N GOLDEN STATE BLV - 573 | 1857 N/B-2 | 61 |
| N GOLDEN STATE BLV - 573 | 1857 S/B | 86 |
| N GOLDEN STATE BLV - 573 | 1857-A N/B | 86 |
| N GOLDEN STATE BLV - 573 | 1858 S/B | 25 |
| N GOLDEN STATE BLV - 573 | 1859 N/B | 75 |
| N GOLDEN STATE BLV - 573 | 1859 S/B | 75 |
| N GOLDEN STATE BLV - 573 | 1860 N/B-1 | 75 |
| N GOLDEN STATE BLV - 573 | 1860 N/B-2 | 18 |
| N GOLDEN STATE BLV - 573 | 1860 N/B-3 | 40 |
| N GOLDEN STATE BLV - 573 | 1860 N/B-4 | 72 |
| N GOLDEN STATE BLV - 573 | 1860 N/B-5 | 80 |
| N GOLDEN STATE BLV - 573 | 1860 S/B-1 | 73 |
| N GOLDEN STATE BLV - 573 | 1860 S/B-2 | 75 7 |
| N GOLDEN STATE BLV - 573 | 1860 S/B-3 | |
| N GOLDEN STATE BLV - 573 | 1860 S/B-5 | 72 73 |
| N GOLDEN STATE BLV - 573 N GOLDEN STATE BLV - 573 | 1861 N/B-1 1861 N/B-2 | 18 |
| | | |
| N GOLDEN STATE BLV - 573 N GOLDEN STATE BLV - 573 | 1861 N/B-3 1861 N/B-4 | 73 37 |
| N GOLDEN STATE BLV - 573 | 1861 N/B-4 1861 S/B-1 | 75 |
| N GOLDEN STATE BLV - 573 | 1861 S/B-2 | 75 51 |
| N GOLDEN STATE BLV - 573 | 1861 S/B-2 1861 S/B-3 | 65 |
| N GOLDEN STATE BLV - 573 | 1862 N/B-1 | 42 |
| N GOLDEN STATE BLV - 573 | 1862 N/B-1 | 46 |
| TO SOLDEN STATE DEV - 3/3 | 1002 N/D-Z | 70 |

| N GOLDEN STATE BLV - 573 | 1862 S/B-1 | 73 |
|--------------------------|------------|----|
| N GOLDEN STATE BLV - 573 | 1862 S/B-3 | 75 |
| N GOLDEN STATE BLV - 573 | 1862 S/B-4 | 73 |
| N GOLDEN STATE BLV - 573 | 1863 N/B | 46 |
| N GOLDEN STATE BLV - 573 | 1863 S/B-1 | 61 |
| N GOLDEN STATE BLV - 573 | 1863 S/B-2 | 54 |
| N GOLDEN STATE BLV - 573 | 1864 N/B | 6 |
| N GOLDEN STATE BLV - 573 | 1864 S/B | 0 |
| N GOLDEN STATE BLV - 573 | 1865 N/B | 60 |
| N GOLDEN STATE BLV - 573 | 1865 S/B | 57 |
| N JOHNSON RD - 574 | 1533 | 77 |
| N JOHNSON RD - 574 | 1534-A | 58 |
| N JOHNSON RD - 574 | 1539 | 78 |
| N JOHNSON RD - 574 | 1540-A | 53 |
| N JOHNSON RD - 574 | 1544-A | 66 |
| N JOHNSON RD - 574 | 1548-A | 0 |
| N JOHNSON RD - 574 | 1550-A | 3 |
| N JOHNSON RD - 574 | 1554-A | 12 |
| N JOHNSON RD - 574 | 1556 | 89 |
| N KILROY RD - 575 | 3314-A | 73 |
| N KILROY RD - 575 | 3316-A | 85 |
| N KILROY RD - 575 | 3318-A | 82 |
| N KILROY RD - 575 | 563 | 86 |
| N LAUREL ST - 576 | 364 | 28 |
| N LAUREL ST - 576 | 365 | 79 |
| N OLIVE AVE - 577 | 2311-A | 88 |
| N OLIVE AVE - 577 | 2313-A | 78 |
| N OLIVE AVE - 577 | 2315 | 68 |
| N OLIVE AVE - 577 | 2316-A | 72 |
| N OLIVE AVE - 577 | 2318-A | 59 |
| N OLIVE AVE - 577 | 2322-A | 0 |
| N OLIVE AVE - 577 | 2326-A | 9 |
| N OLIVE AVE - 577 | 2330 | 43 |
| N OLIVE AVE - 577 | 2331-A | 75 |
| N OLIVE AVE - 577 | 2333 | 66 |
| N OLIVE AVE - 577 | 2334 | 62 |
| N OLIVE AVE - 577 | 2335 | 65 |
| N OLIVE AVE - 577 | 2336 | 67 |
| N OLIVE AVE - 577 | 2337-A | 68 |
| N OLIVE AVE - 577 | 2337-В | 29 |
| N OLIVE AVE - 577 | 2338-A | 89 |
| N OLIVE AVE - 577 | 2338_B | 48 |
| N OLIVE AVE - 577 | 2339-A | 76 |
| N ORANGE ST - 578 | 344-A | 21 |
| N ORANGE ST - 578 | 346 | 0 |
| N PALM ST - 579 | 1668 | 77 |
| | | |

| N PALM ST - 579 | 1669-A | 77 |
|-----------------------|--------|----|
| N PALM ST - 579 | 1673 | 79 |
| N PALM ST - 579 | 1674-A | 76 |
| N PALM ST - 579 | 1676-A | 70 |
| N PALM ST - 579 | 1678 | 30 |
| N QUINCY RD - 580 | 829-A | 48 |
| N QUINCY RD - 580 | 832-A | 0 |
| N QUINCY RD - 580 | 834-A | 0 |
| N QUINCY RD - 580 | 839 | 78 |
| N QUINCY RD - 580 | 840-A | 0 |
| N QUINCY RD - 580 | 844-A | 8 |
| N QUINCY RD - 580 | 847-A | 50 |
| N QUINCY RD - 580 | 851-A | 32 |
| N QUINCY RD - 580 | 854 | 87 |
| N QUINCY RD - 580 | 855 | 74 |
| N QUINCY RD - 580 | 856 | 78 |
| N SODERQUIST RD - 581 | 1390-A | 42 |
| N SODERQUIST RD - 581 | 1391-A | 65 |
| N SODERQUIST RD - 581 | 1396 | 74 |
| N TEGNER RD - 582 | 2785 | 0 |
| N TEGNER RD - 582 | 3376 | 72 |
| N TEGNER RD - 582 | 3377 | 82 |
| N TEGNER RD - 582 | 3378 | 64 |
| N TEGNER RD - 582 | 611-A | 80 |
| N TEGNER RD - 582 | 613 | 78 |
| N TEGNER RD - 582 | 614 | 77 |
| N THOR ST - 583 | 1785 | 81 |
| N THOR ST - 583 | 1786-A | 60 |
| N THOR ST - 583 | 1789 | 39 |
| N THOR ST - 583 | 1790-A | 16 |
| N TULLY RD - 584 | 1079-A | 65 |
| N TULLY RD - 584 | 1085 | 45 |
| N TULLY RD - 584 | 1086-A | 53 |
| N TULLY RD - 584 | 1091-A | 70 |
| N TULLY RD - 584 | 1095 | 55 |
| N TULLY RD - 584 | 1096-A | 14 |
| N TULLY RD - 584 | 1098-A | 75 |
| N WALNUT RD - 585 | 2392-A | 45 |
| N WALNUT RD - 585 | 2394-A | 52 |
| N WALNUT RD - 585 | 2397-A | 54 |
| N WALNUT RD - 585 | 2402-A | 73 |
| N WALNUT RD - 585 | 2404-A | 73 |
| N WALNUT RD - 585 | 2407-A | 82 |
| N WALNUT RD - 585 | 2409-A | 83 |
| N WALNUT RD - 585 | 621 | 5 |
| N WALNUT RD - 585 | 622-A | 7 |
| | | |

| N WALNUT RD - 585 | C22 D | 2 |
|---------------------------|----------------|------------------|
| | 622-B | 2 1 |
| N WARING RD - 586 | 952-A | |
| N WARING RD - 586 | 952-B | 0 |
| N WARING RD - 586 | 953-A | 0 |
| N WARING RD - 586 | 953-B | 88 |
| N WASHINGTON RD - 587 | 607 | 78 |
| N WASHINGTON RD - 587 | 608 | 78 - 2 |
| NATHAN CT - 588 | 1059 | 78 |
| NEWCOMB AVE - 589 | 3125-A | 12 |
| NEWTON CT - 590 | 3737 | 76 |
| NIAGRA ST - 591 | 3220-A | 40 |
| NIEL AVE - 592 | 692 | 68 |
| NIKKI ANN WY - 593 | 1108-A | 47 |
| NOBLE LN - 594 | 1181-A | 81 |
| NODA ST - 595 | 1684 | 47 |
| NORDIC WY - 596 | 1568 | 64 |
| NORTH AVE - 597 | 2177 | 60 |
| NORTH AVE - 597 | 2178 | 66 |
| NORTH AVE - 597 | 2179-A | 53 |
| NORTH HIGHLANDS AVE - 598 | 2219-A | 48 |
| NORTH PARK CT - 599 | 2477 | 65 |
| NORTHSIDE CT - 600 | 2213 | 63 |
| NORTHWESTERN CT - 601 | 2023 | 60 |
| NORWICH LN - 602 | 3255 | 62 |
| NOVO DR - 603 | 919-A | 13 |
| NOVO DR - 603 | 920 | 16 |
| OAK CREST DR - 604 | 3333 | 84 |
| OAK CREST DR - 604 | 3334-A | 83 |
| OAK CREST DR - 604 | 3337 | 83 |
| OAK ST - 605 | 1623-A | 23 |
| OAK ST - 605 | 1623-B | 78 |
| OAK ST - 605 | 1624 | 0 |
| OAK ST - 605 | 1625-A | 40 |
| OAK ST - 605 | 1627-A | 76 |
| OAK VIEW CT - 606 | 3340 | 84 |
| OAKFIELD DR - 607 | 3515 | 87 |
| OGDEN WY - 608 | 1144 | 58 |
| OLD ROSE LN - 609 | 3545 | 86 |
| OLD ROSE LN - 609 | 3546 | 86 |
| OLD VINEYARD RD - 610 | 1522-A | 19 |
| OLEANDER LN - 611 | 1752-A | 19 |
| OPPELT WY - 612 | 1/32-A 1498 | 40 |
| | 1498 1358-A | 63 |
| ORCHARD ST - 613 | | |
| ORCHID LN - 614 | 3385 | 84 |
| OXFORD CT - 616 | 2026 | 54 |
| OXFORD AVE - 615 | 2028 | 53 |

| OXFORD AVE - 615 | 2029-A | 40 |
|------------------------|--------|----------|
| PACER WY - 617 | 1222 | 89 |
| PACIFIC GROVE CT - 618 | 3671 | 82 |
| PADDOCK LN - 619 | 927-A | 65 |
| PAISLEY LN - 620 | 944 | 94 |
| PALACE CT - 621 | 790 | 72 |
| PALACIA CT - 622 | 1490 | 22 |
| PALMER DR - 623 | 724 | 70 |
| PALMER DR - 623 | 725 | 61 |
| PANORAMA AVE - 624 | 3344-A | 87 |
| PANORAMA AVE - 624 | 3347-A | 87 |
| PARK ST - 625 | 1365-A | 0 |
| PARK ST - 625 | 1367 | 19 |
| PARK ST - 625 | 1368-A | 15 |
| PARK ST - 625 | 1371 | 25 |
| PARKSIDE CT - 626 | 2846 | 86 |
| PARNELL AVE - 627 | 1321 | 40 |
| PARNELL AVE - 627 | 1335 | 67 |
| PARQUET WY - 628 | 3353 | 87 |
| PASADERA WY - 629 | 3472 | 86 |
| PASEO DEL SOL - 632 | 3003-A | 90 |
| PASEO BELLEZA - 630 | 3034-B | 86 |
| PASEO BELLEZA - 630 | 3034-C | 79 |
| PASEO BELLEZA - 630 | 3484-B | 79 |
| PASEO BELLEZA - 630 | 3484-C | 86 |
| PASEO DE LEON - 631 | 3553-A | 86 |
| PASEO DE LEON - 631 | 3554-A | 86 |
| PASEO DEL SOL - 632 | 3560-A | 86 |
| PASEO ENTRADA - 633 | 3576-A | 65 |
| PASEO ENTRADA - 633 | 3570-A | 71 |
| PASTORAL AVE - 634 | 3521-A | 87 |
| PATCHWORK CT - 635 | 3408 | 83 |
| PATHWAY LN - 636 | 3429-A | 83 |
| PAULA CT - 637 | 3675 | 82 |
| PAVILLION WY - 638 | 1172-A | 82 |
| PAYNE WY - 639 | 1258 | 79 |
| PEACE WY - 640 | 2069 | 48 |
| PEACOCK DR - 641 | 709-A | 63 |
| PECAN WY - 642 | 1260 | 79 |
| PEDRAS RD - 643 | 2109-A | 78 |
| PEDRAS RD - 643 | 2109-B | 0 |
| PEDRAS RD - 643 | 2110-A | 0 |
| PEDRAS RD - 643 | 2116 | 0 |
| PEDRAS RD - 643 | 2117 | 34 |
| PEDRAS RD - 643 | 2118 | 75 51 |
| PENN AVE - 644 | 2502 | 51 |

| PENN AVE - 644 PEONY LN - 645 PEONY LN - 645 PEPPERRIDGE DR - 646 PERNET CT - 647 PERSIAN LN - 648 PERSIAN LN - 648 PERSIMMON RD - 649 PICARD LN - 650 PICARD LN - 651 PICARD LN - 651 PICARD LN - 652 PIEDMONT AVE - 653 PIEDMONT AVE - 653 PIEDMONT AVE - 654 PINE VALLEY CT - 654 PINE WOOD ST - 656 PINO AK CT - 100 PINTO WY - 657 PIONEER AVE - 658 PIONEER AVE - 658 PIONEER AVE - 658 PIUMWOOD CT - 660 PINTO WY - 661 POLO CT - 662 POLOUS DR - 981 POLO CT - 664 PORSCHE STRASSE - 665 PORTO FINO ST - 667 PORSCHE DR - 668 PORTO FINO ST - 667 PORSCHE STRASSE - 665 PORTO FINO ST - 667 PORSCHE STRASSE - 665 PORTO FINO ST - 667 PORSCHE DR - 668 PORTO FINO ST - 667 PORSCHE DR - 668 PORTO FINO ST - 667 PORSCHE STRASSE - 665 PORTO FINO ST - 667 PORSCHE STRASSE - 665 PORTO FINO ST - 667 PORSCHE STRASSE - 665 PORTO FINO ST - 667 PORSCHE STRASSE - 665 PORTO FINO ST - 667 PORSCHE STRASSE - 665 PORTO FINO ST - 667 PORSCHE STRASSE - 665 PORTO FINO ST - 667 PORSCHE STRASSE - 665 PORTO FINO ST - 667 | |
|---|--|
| PEPPERRIDGE DR - 646 PERNET CT - 647 PERNET CT - 647 PERSIAN LN - 648 PERSIAN LN - 648 PERSIMMON RD - 649 PERSIMMON RD - 649 PICARD CT - 650 PICARD LN - 651 PICARD LN - 651 PICARD LN - 652 PIEDMONT AVE - 653 PIEDMONT AVE - 653 PIEDMONT AVE - 654 PINE VALLEY CT - 654 PINEHURST DR - 655 PINEWOOD ST - 656 PINTO WY - 657 PINOAK CT - 100 PIONEER AVE - 658 PIONEER AVE - 658 PIONEER AVE - 658 PIONEER AVE - 658 PICARD LN - 659 PICARD LN - 659 PICARD LN - 659 PICARD LN - 650 PICARD LN - 651 PICARD LN - 651 PICARD LN - 652 PICARD LN - 655 POLO CT - 660 PICARD LN - 661 PICARD LN - 661 PICARD LN - 663 POLO CT - 664 PORSCHE STRASSE - 665 PORTER WY - 666 PORTO FINO ST - 667 | |
| PERNET CT - 647 PERSIAN LN - 648 PERSIAN LN - 648 PERSIMMON RD - 649 PERSIMMON RD - 649 PICARD CT - 650 PICARD LN - 651 PICARD LN - 651 PICARD LN - 652 PIEDMONT AVE - 653 PIEDMONT AVE - 653 PINE VALLEY CT - 654 PINE VALLEY CT - 654 PINEWOOD ST - 656 PINEWOOD ST - 656 PINTO WY - 657 PIONEER AVE - 658 PICABLEY CT - 660 PICABLEY CT - 660 PICABLEY CT - 660 PICABLEY CT - 664 POLK AVE - 661 POLK AVE - 661 POLO CT - 662 POLOUS DR - 981 POLO CT - 664 PORSCHE STRASSE - 665 PORTER WY - 666 PORTO FINO ST - 667 | |
| PERSIAN LN - 648 129 59 PERSIMMON RD - 649 3589-A 91 PICARD CT - 650 1250 78 PICARD LN - 651 1251-A 80 PICCADILLY LN - 652 3400-A 85 PIEDMONT AVE - 653 2228 43 PINE VALLEY CT - 654 3146 68 PINEHURST DR - 655 2457 84 PINEWOOD ST - 656 138-A 79 PIN OAK CT - 100 100 86 PINTO WY - 657 1215-A 81 PIONEER AVE - 658 2147 0 PIONEER AVE - 658 2148 37 PIONEER AVE - 658 2149 59 PIRO CT - 659 3438 61 PLUMWOOD CT - 660 147 63 POLK AVE - 661 3327 91 POLO CT - 662 1120 82 POLOUS DR - 981 1002 81 POLYVIEW DR - 663 2347-A 68 POMONA CT - 664 2053 40 PORSCHE STRASSE - 665 3740-A 51 PORSCHE STRASSE - 665 3744 55 PORTER WY - 666 1106 53 PORTO FINO ST - 667 2716-A 82 | |
| PERSIMMON RD - 649 PICARD CT - 650 PICARD LN - 651 PICARD LN - 651 PICARD LN - 652 PIEDMONT AVE - 653 PIEDMONT AVE - 653 PINE VALLEY CT - 654 PINEHURST DR - 655 PINEWOOD ST - 656 PINEWOOD ST - 656 PINEWOOD ST - 656 PINEWOOD ST - 657 PINO AK CT - 100 PIONEER AVE - 658 PIONEER AVE - 658 PIONEER AVE - 658 PIONEER AVE - 658 PIRO CT - 659 PIRO CT - 660 PINTO WY - 661 POLK AVE - 661 POLK AVE - 661 POLK AVE - 663 POLOUS DR - 981 POLOYIEW DR - 663 POMONA CT - 664 PORSCHE STRASSE - 665 PORTER WY - 666 PORTO FINO ST - 667 PORTO FINO ST - 667 PORTOR FINO ST - 667 | |
| PICARD CT - 650 PICARD LN - 651 PICARD LN - 651 PICARD LN - 651 PICARD LN - 652 PIEDMONT AVE - 653 PIEDMONT AVE - 653 PINE VALLEY CT - 654 PINEHURST DR - 655 PINEWOOD ST - 656 PINEWOOD ST - 656 PINEWOOD ST - 656 PINTO WY - 657 PIONEER AVE - 658 PICONEER AVE - 658 PICONEER AVE - 660 PICONEER AVE - 661 POLK AVE - 661 POLK AVE - 661 POLO CT - 662 POLOUS DR - 981 POLOYVIEW DR - 663 POMONA CT - 664 PORSCHE STRASSE - 665 PORTOR INO ST - 667 | |
| PICARD LN - 651 PICCADILLY LN - 652 PIEDMONT AVE - 653 PIEDMONT AVE - 653 PINE VALLEY CT - 654 PINEHURST DR - 655 PINEWOOD ST - 656 PINEWOOD ST - 656 PINTO WY - 657 PIONEER AVE - 658 PIONEER AVE - 658 PIONEER AVE - 658 PIONEER AVE - 668 PLUMWOOD CT - 660 PLUMWOOD CT - 660 POLK AVE - 661 POLO CT - 662 POLOUS DR - 981 POLYVIEW DR - 663 PORSCHE STRASSE - 665 PORTER WY - 666 PORTO FINO ST - 667 PORTO FINO ST - 667 PORTOFINO ST - 667 PORTOFINO ST - 667 PORTOFINO ST - 667 | |
| PICCADILLY LN - 652 PIEDMONT AVE - 653 PIEDMONT AVE - 653 PINE VALLEY CT - 654 PINE VALLEY CT - 654 PINEHURST DR - 655 PINEWOOD ST - 656 PINEWOOD ST - 656 PINEWOOD ST - 656 PINTO WY - 657 PIN OAK CT - 100 PINTO WY - 657 PIONEER AVE - 658 PIONEER AVE - 658 PIONEER AVE - 658 PIONEER AVE - 658 PIRO CT - 659 PIRO CT - 660 PINTO WY - 661 PUMWOOD CT - 660 PINTO WY - 657 POLOUS DR - 981 POLO CT - 663 POLYVIEW DR - 663 PORSCHE STRASSE - 665 PORTER WY - 666 PORTO FINO ST - 667 PORTO FINO ST - 667 PORTO FINO ST - 667 | |
| PIEDMONT AVE - 653 PINE VALLEY CT - 654 PINEHURST DR - 655 PINEWOOD ST - 656 PINEWOOD ST - 656 PINTO WY - 657 PIONEER AVE - 658 PIONEER AVE - 658 PIRO CT - 659 PIRO CT - 660 PINTO WY - 661 POLK AVE - 661 POLO CT - 662 POLOUS DR - 981 POLYVIEW DR - 663 PORSCHE STRASSE - 665 PORTER WY - 666 PORTO FINO ST - 667 PORTOR FINO ST - 667 PORTOR WAS AS A | |
| PINE VALLEY CT - 654 PINEHURST DR - 655 PINEWOOD ST - 656 PINEWOOD ST - 656 PINEWOOD ST - 656 PINEWOOD ST - 656 PINEWOOD ST - 657 PINEWOOD ST - 658 PINEWOOD ST - 658 PINEWOOD ST - 658 PINEWOOD ST - 658 PINEWOOD ST - 659 PINEWOOD ST - 660 PINEWOOD ST - 660 PINEWOOD ST - 661 POLK AVE - 661 POLO ST - 662 POLOUS DR - 981 POLOUS DR - 981 POLYVIEW DR - 663 PORSCHE STRASSE - 665 PORSCHE STRASSE - 665 PORTER WY - 666 PORTO FINO ST - 667 PORTO FINO ST - 667 | |
| PINEHURST DR - 655 PINEWOOD ST - 656 PINEWOOD ST - 656 PIN OAK CT - 100 PINTO WY - 657 PIONEER AVE - 658 PIONEER AVE - 659 PIRO CT - 659 PIRO CT - 660 POLK AVE - 661 POLK AVE - 661 POLO CT - 662 POLOUS DR - 981 POLYVIEW DR - 663 PORSCHE STRASSE - 665 PORSCHE STRASSE - 665 PORTER WY - 666 PORTO FINO ST - 667 | |
| PINEWOOD ST - 656 138-A 79 PIN OAK CT - 100 100 86 PINTO WY - 657 1215-A 81 PIONEER AVE - 658 2147 0 PIONEER AVE - 658 2148 37 PIONEER AVE - 658 2149 59 PIRO CT - 659 3438 61 PLUMWOOD CT - 660 147 63 POLK AVE - 661 3327 91 POLO CT - 662 1120 82 POLOUS DR - 981 1002 81 POLYVIEW DR - 663 2347-A 68 POMONA CT - 664 2053 40 PORSCHE STRASSE - 665 3740-A 51 PORSCHE STRASSE - 665 3744 55 PORTER WY - 666 1106 53 PORTO FINO ST - 667 2716-A 82 | |
| PIN OAK CT - 100 100 86 PINTO WY - 657 1215-A 81 PIONEER AVE - 658 2147 0 PIONEER AVE - 658 2148 37 PIONEER AVE - 658 2149 59 PIRO CT - 659 3438 61 PLUMWOOD CT - 660 147 63 POLK AVE - 661 3327 91 POLO CT - 662 1120 82 POLOUS DR - 981 1002 81 POLYVIEW DR - 663 2347-A 68 POMONA CT - 664 2053 40 PORSCHE STRASSE - 665 3740-A 51 PORSCHE STRASSE - 665 3744 55 PORTER WY - 666 1106 53 PORTO FINO ST - 667 2716-A 82 | |
| PINTO WY - 657 PIONEER AVE - 658 PIONEER AVE - 658 PIONEER AVE - 658 PIONEER AVE - 658 PIRO CT - 659 PLUMWOOD CT - 660 POLK AVE - 661 POLO CT - 662 POLOUS DR - 981 POLYVIEW DR - 663 POMONA CT - 664 PORSCHE STRASSE - 665 PORTER WY - 666 PORTO FINO ST - 667 | |
| PIONEER AVE - 658 2147 0 PIONEER AVE - 658 2148 37 PIONEER AVE - 658 2149 59 PIRO CT - 659 3438 61 PLUMWOOD CT - 660 147 63 POLK AVE - 661 3327 91 POLO CT - 662 1120 82 POLOUS DR - 981 1002 81 POLYVIEW DR - 663 2347-A 68 POMONA CT - 664 2053 40 PORSCHE STRASSE - 665 3740-A 51 PORSCHE STRASSE - 665 3744 55 PORTER WY - 666 1106 53 PORTO FINO ST - 667 2716-A 82 | |
| PIONEER AVE - 658 2148 37 PIONEER AVE - 658 2149 59 PIRO CT - 659 3438 61 PLUMWOOD CT - 660 147 63 POLK AVE - 661 3327 91 POLO CT - 662 1120 82 POLOUS DR - 981 1002 81 POLYVIEW DR - 663 2347-A 68 POMONA CT - 664 2053 40 PORSCHE STRASSE - 665 3740-A 51 PORSCHE STRASSE - 665 3744 55 PORTER WY - 666 1106 53 PORTO FINO ST - 667 2716-A 82 | |
| PIONEER AVE - 658 2149 59 PIRO CT - 659 3438 61 PLUMWOOD CT - 660 147 63 POLK AVE - 661 3327 91 POLO CT - 662 1120 82 POLOUS DR - 981 1002 81 POLYVIEW DR - 663 2347-A 68 POMONA CT - 664 2053 40 PORSCHE STRASSE - 665 3740-A 51 PORSCHE STRASSE - 665 3744 55 PORTER WY - 666 1106 53 PORTO FINO ST - 667 2716-A 82 | |
| PIRO CT - 659 3438 61 PLUMWOOD CT - 660 147 63 POLK AVE - 661 3327 91 POLO CT - 662 1120 82 POLOUS DR - 981 1002 81 POLYVIEW DR - 663 2347-A 68 POMONA CT - 664 2053 40 PORSCHE STRASSE - 665 3740-A 51 PORSCHE STRASSE - 665 3744 55 PORTER WY - 666 1106 53 PORTO FINO ST - 667 2716-A 82 | |
| PLUMWOOD CT - 660 147 63 POLK AVE - 661 3327 91 POLO CT - 662 1120 82 POLOUS DR - 981 1002 81 POLYVIEW DR - 663 2347-A 68 POMONA CT - 664 2053 40 PORSCHE STRASSE - 665 3740-A 51 PORSCHE STRASSE - 665 3744 55 PORTER WY - 666 1106 53 PORTO FINO ST - 667 2716-A 82 | |
| POLK AVE - 661 3327 91 POLO CT - 662 1120 82 POLOUS DR - 981 1002 81 POLYVIEW DR - 663 2347-A 68 POMONA CT - 664 2053 40 PORSCHE STRASSE - 665 3740-A 51 PORSCHE STRASSE - 665 3744 55 PORTER WY - 666 1106 53 PORTO FINO ST - 667 2716-A 82 | |
| POLO CT - 662 1120 82 POLOUS DR - 981 1002 81 POLYVIEW DR - 663 2347-A 68 POMONA CT - 664 2053 40 PORSCHE STRASSE - 665 3740-A 51 PORSCHE STRASSE - 665 3744 55 PORTER WY - 666 1106 53 PORTO FINO ST - 667 2716-A 82 | |
| POLOUS DR - 981 1002 81 POLYVIEW DR - 663 2347-A 68 POMONA CT - 664 2053 40 PORSCHE STRASSE - 665 3740-A 51 PORSCHE STRASSE - 665 3744 55 PORTER WY - 666 1106 53 PORTO FINO ST - 667 2716-A 82 | |
| POLYVIEW DR - 663 2347-A 68 POMONA CT - 664 2053 40 PORSCHE STRASSE - 665 3740-A 51 PORSCHE STRASSE - 665 3744 55 PORTER WY - 666 1106 53 PORTO FINO ST - 667 2716-A 82 | |
| POMONA CT - 664 2053 40 PORSCHE STRASSE - 665 3740-A 51 PORSCHE STRASSE - 665 3744 55 PORTER WY - 666 1106 53 PORTO FINO ST - 667 2716-A 82 | |
| PORSCHE STRASSE - 665 3740-A 51 PORSCHE STRASSE - 665 3744 55 PORTER WY - 666 1106 53 PORTO FINO ST - 667 2716-A 82 | |
| PORSCHE STRASSE - 665 3744 55 PORTER WY - 666 1106 53 PORTO FINO ST - 667 2716-A 82 | |
| PORTER WY - 666 1106 53 PORTO FINO ST - 667 2716-A 82 | |
| PORTO FINO ST - 667 2716-A 82 | |
| | |
| DOST OAK DD 660 3533 00 | |
| POST OAK DR - 668 3532 86 | |
| POTOMAC AVE - 669 3095-A 20 | |
| POWERS CT - 670 609 83 | |
| PRAIRIE FALCON WY - 671 2588 88 | |
| PRAIRIE FALCON WY - 671 2589 88 | |
| PRIMROSE LN - 672 1762 49 | |
| PRINCETON CT - 673 3278 51 | |
| PROVIDENCE LN - 674 3492 85 | |
| PROVO ST - 675 1146-A 56 | |
| PURPLE SAGE LN - 676 2939 95 | |
| PUTNAM CT - 677 2904 73 | |
| QUAIL CT - 678 1070 67 | |
| QUEENSLAND AVE - 679 2726 66 | |
| RACE ST - 680 1602 45 | |
| RADCLIFFE WY - 681 3188 59 | |
| RADFORD WY - 682 3779-A 56 | |
| RADIO ST - 683 502 0 | |

| | i | |
|----------------------|--------|----|
| RAINER WY - 684 | 1744 | 88 |
| RALEIGH CT - 685 | 934 | 43 |
| RAMIN DR - 686 | 3711 | 84 |
| RAMSON DR - 687 | 1730-A | 93 |
| RAY CT - 688 | 157 | 70 |
| RED OAK CT - 689 | 3364 | 87 |
| REDBUD LN - 690 | 2943-A | 88 |
| REDHAWK CI - 691 | 722 | 74 |
| REDHILL WY - 692 | 1886 | 88 |
| REDPOLL CT - 693 | 3702 | 60 |
| REFLECTION AVE - 694 | 2648-A | 88 |
| REFLECTION AVE - 694 | 2650 | 38 |
| REGIS ST - 695 | 3219 | 0 |
| REINHOLZ AVE - 696 | 2872 | 76 |
| REXHAM CT - 697 | 802 | 82 |
| RICE AVE - 698 | 2244 | 47 |
| RICHARD ST - 699 | 3122 | 48 |
| RIVIERA WY - 700 | 1681-A | 43 |
| ROANOKE CT - 701 | 3181 | 33 |
| ROANOKE CT - 701 | 3182 | 60 |
| ROBBIN WY - 702 | 2496-A | 41 |
| ROBERTS RD - 703 | 3600 | 22 |
| ROBERTS RD - 703 | 3601-A | 74 |
| ROBERTS RD - 703 | 3604-A | 79 |
| ROCHELLE AVE - 704 | 2057-A | 29 |
| ROCHESTER CT - 705 | 3185 | 12 |
| ROCKFORD WY - 706 | 1680 | 31 |
| ROCKHURST LN - 707 | 3768 | 39 |
| ROCKWOOD AVE - 708 | 144-A | 4 |
| ROHRER DR - 709 | 2224-A | 22 |
| ROMEO LN - 710 | 1721-A | 94 |
| ROSE GARDEN WY - 711 | 2701 | 83 |
| ROSE ST - 712 | 1614-A | 73 |
| ROSE ST - 712 | 1618-A | 66 |
| ROSE ST - 712 | 1621 | 34 |
| ROSEBOROUGH CT - 713 | 758 | 66 |
| ROSENTHAL DR - 714 | 2906 | 84 |
| ROSENTHAL DR - 714 | 2907 | 63 |
| ROSEWOOD DR - 715 | 50 | 53 |
| ROTH CT - 716 | 1050 | 28 |
| ROTH WY - 717 | 1051-A | 74 |
| ROTHBURY CT - 718 | 794 | 78 |
| ROYAL WOOD LN - 719 | 1194 | 89 |
| RUBLE RD - 720 | 584 | 78 |
| RUNYAN DR - 721 | 2196 | 30 |
| RUTGERS AVE - 722 | 2251 | 28 |
| | | |

| RYKER CT - 723 | 1255 | 71 |
|--------------------------|--------|----------|
| S 1ST ST - 724 | 1409-A | 47 |
| S 1ST ST - 724 | 430 | 0 |
| S 1ST ST - 724 | 431-A | 22 |
| S 1ST ST - 724 | 433-A | 62 |
| S BEECH ST - 725 | 352 | 0 |
| S BEECH ST - 725 | 353 | 0 |
| S BERKELEY AVE - 726 | 1812 | 41 |
| S BERKELEY AVE - 726 | 1814-A | 43 |
| S BERKELEY AVE - 726 | 1816 | 0 |
| S BERKELEY AVE - 726 | 1817-A | 0 |
| S BROADWAY AVE - 727 | 1446 | 78 |
| S BROADWAY AVE - 727 | 1447 | 78 |
| S BROADWAY AVE - 727 | 1448 | 78 |
| S BROADWAY AVE - 727 | 1449-A | 26 |
| S CENTER ST - 728 | 1827-A | 9 |
| S CENTER ST - 728 | 1829-A | 34 |
| S CENTER ST - 728 | 1831 | 36 |
| S CENTER ST - 728 | 1832 | 77 |
| S DENAIR AVE - 729 | 1651 | 18 |
| S GOLDEN STATE BLV - 730 | 1841 | 75 |
| S GOLDEN STATE BLV - 730 | 1842-A | 75 |
| S GOLDEN STATE BLV - 730 | 1845 | 67 |
| S KILROY RD - 731 | 564 | 55 |
| S KILROY RD - 731 | 565 | 39 |
| S KILROY RD - 731 | 566-A | 10 |
| S KILROY RD - 731 | 569 | 82 |
| S LAUREL ST - 732 | 355 | 21 |
| S LAUREL ST - 732 | 356 | 25 |
| | | |
| S LAUREL ST - 732 | 357 | 35 25 |
| S MINARET AVE - 733 | 1716 | 25 |
| S MINARET AVE - 733 | 1717 | 23 |
| S MINARET AVE - 733 | 1718 | 16 |
| S MINARET AVE - 733 | 1719 | 27 |
| S ORANGE ST - 734 | 334-A | 0 |
| S ORANGE ST - 734 | 336 | 43 |
| S ORANGE ST - 734 | 337 | 0 |
| S ORANGE ST - 734 | 338-A | 34 |
| S ORANGE ST - 734 | 341-A | 30 |
| S PALM ST - 735 | 1664-A | 0 |
| S PALM ST - 735 | 1666 | 18 |
| S PALM ST - 735 | 1667-A | 78 |
| S PALM ST - 735 | 1667-B | 27 |
| S ROSE ST - 736 | 1610 | 7 |
| S ROSE ST - 736 | 1611 | 33 |
| S ROSE ST - 736 | 1612 | 2 |

| S ROSE ST - 736 | 1613 | 45 |
|---|----------------|----------|
| S SODERQUIST RD - 737 | 1307 N/B | 78 |
| S SODERQUIST RD - 737 | 1307 S/B | 20 |
| S SODERQUIST RD - 737 | 1308 | 0 |
| S SODERQUIST RD - 737 | 1309-A | 3 |
| S SODERQUIST RD - 737 | 1311 | 24 |
| S SODERQUIST RD - 737 | 1312 | 72 |
| S SODERQUIST RD - 737 | 1313 | 0 |
| S TEGNER RD - 738 | 596 | 19 |
| S TEGNER RD - 738 | 597-A | 0 |
| S TEGNER RD - 738 | 597-B | 61 |
| S TEGNER RD - 738 | 599 | 39 |
| S TEGNER RD - 738 | 600-A | 70 |
| S TEGNER RD - 738 | 602 | 46 |
| S TEGNER RD - 738 | 603 | 54 |
| S THOR ST - 739 | 1780-A | 39 |
| S THOR ST - 739 | 1783 | 44 |
| S THOR ST - 739 | 1784 | 64 |
| S TULLY RD - 740 | 1304-A | 0 |
| S WALNUT RD - 741 | 623 | 68 |
| S WALNUT RD - 741 | 624-A | 0 |
| S WALNUT RD - 741 | 624-B | 48 |
| S WALNUT RD - 741 | 625 | 43 |
| S WALNUT RD - 741 | 626 | 0 |
| S WASHINGTON RD - 742 | 605 | 30 |
| S WASHINGTON RD - 742 | 606 | 75 |
| SABINO ST - 743 | 2958 | 88 |
| SAGE WY - 744 | 3416 | 84 |
| SAI LN - 745 | 3158-A | 72 20 |
| SALEM WY - 746 | 2747 | 29 |
| SALLY PL - 747 | 750 | 50 72 |
| SAMANTHA WY - 748 SAN JOAQUIN ST - 749 | 3224 1428 | 72 63 |
| SAN JOAQUIN ST - 749 | | 63 52 |
| SANDSTONE ST - 750 | 1429 3380-A | 82 |
| SANDY WY - 751 | 2832-A | 82 |
| SANDY WY - 751 | 2837-A | 82 |
| SANTA CRUZ CT - 752 | 2019 | 80 |
| SANTA YNEZ AVE - 754 | 2735-A | 71 |
| SANTA MARIA PL - 753 | 3200 | 77 |
| SANTOS ST - 756 | 3173 | 36 |
| SANTOS CT - 755 | 3174 | 63 |
| SARGON PL - 757 | 2192 | 88 |
| SAROLOU DR - 758 | 3084 | 72 |
| SCONYERS CT - 759 | 786 | 68 |
| SCOTTLEE DR - 760 | 3086-A | 77 |
| 55511222 DIC 766 | 3300 / (| ,, |

| SODERSTORM LN - 103 | 100 | 59 |
|------------------------|---------|----|
| SEABORG ST - 761 | 3228 | 72 |
| SEABORG ST - 761 | 3229-A | 41 |
| SEASIDE WY - 762 | 3669 | 76 |
| SEASONS PARK DR - 763 | 3651-A | 84 |
| SEASONS PARK DR - 763 | 3653-A | 92 |
| SEATTLE CT - 764 | 2010 | 77 |
| SEBASTIAN DR - 765 | 761-A | 56 |
| SERANADE DR - 766 | 3527-A | 86 |
| SERR DR - 767 | 123-A | 63 |
| SERR DR - 767 | 125-A | 51 |
| SHADOW PARK DR - 768 | 1185-A | 83 |
| SHADY OAK CT - 770 | 3338 | 91 |
| SHADY LN - 769 | 3464-B | 88 |
| SHADY LN - 769 | 3464-C | 81 |
| SHASTA ST - 771 | 2128 | 2 |
| SHAWNAN DR - 772 | 1027 | 78 |
| SHERRI WY - 773 | 2499 | 57 |
| SHERWOOD DR - 774 | 679 | 52 |
| SHETLAND WY - 775 | 1196-A | 87 |
| SHIRE WY - 776 | 1212 | 82 |
| SHIRE WY - 776 | 1213-A | 83 |
| SIERRA VISTA DR - 778 | 1483-A | 14 |
| SIERRA ST - 777 | 2134 | 0 |
| SIERRA ST - 777 | 2135 | 0 |
| SIERRA ST - 777 | 2136 | 11 |
| SIERRA ST - 777 | 2137 | 77 |
| SIERRAGLEN AVE - 779 | 93 | 80 |
| SILVER CREEK CT - 780 | 1242 | 82 |
| SILVERTON AVE - 785 | 2484-A | 57 |
| SILVER LUPINE DR - 782 | 2941 | 95 |
| SILVER OAK CT - 783 | 3389-A | 91 |
| SILVER LEAF LN - 781 | 3613 | 84 |
| SILVERGLEN AVE - 784 | 95 | 80 |
| SIMMONS RD - 786 | 2 | 60 |
| SIMON DR - 787 | 717-AA | 15 |
| SIMON DR - 787 | 717-AAA | 54 |
| SKYWAY CT - 788 | 1164 | 71 |
| SMITH DR - 789 | 713 | 63 |
| SMITH DR - 789 | 714 | 46 |
| SMITH DR - 789 | 715 | 17 |
| SNOWBIRD DR - 790 | 3680-A | 84 |
| SNOWMASS LN - 791 | 3686-A | 91 |
| SOLITUDE LN - 792 | 1017 | 56 |
| SORENSON WY - 793 | 2606 | 88 |
| SORREL DR - 794 | 1226-A | 86 |
| - | | |

| SOUTH AVE - 795 | | | |
|--|-------------------------|--------|----|
| SOUTH AVE - 795 | SOUTH AVE - 795 | 1297-A | 32 |
| SOUTH AVE - 795 SOUZA AVE - 796 SOUZA AVE - 796 SOUZA AVE - 796 SPARKLE CT - 797 SPARKLE CT - 797 SPENGLER WY - 798 SPIRIT CT - 799 SPOONBILL WY - 800 SPRINGVILLE WY - 801 SPRUCE ST - 802 STAGEORGE PL - 803 ST GEORGE PL - 803 ST JOSEPH PL - 804 ST JOSEPH PL - 804 ST MARYS CT - 806 ST ALLION WY - 809 STALLION CT - 808 STANISLAUS ST - 810 STANISLAUS ST - 810 STARR AVE - 812 STARR AVE - 812 STARR AVE - 812 STARR AVE - 812 STERN WY - 816 STEVENOT CT - 818 STEVENOT CT - 819 STRALLING LN - 820 STRALLING LN - 820 STRALLING LN - 820 STEVENOT CT - 816 STEVENOT CT - 815 STERLING OAK DR - 814 STERLING RIDGE DR - 827 STRALLING LN - 820 STRALLING LN - 820 STEVENOT CT - 819 STENLING LN - 820 SUMMERTON LN - 829 SUMMERTON LN - 829 SUMMERDALE AVE - 826 | SOUTH AVE - 795 | 1299-A | 47 |
| SOUZA AVE - 796 SPARKLE CT - 797 SPENGLER WY - 798 SPENGLER WY - 800 SPOONBILL WY - 800 SPRINGVILLE WY - 801 SPRUCE ST - 802 SPRUCE ST - 802 SPRUCE ST - 802 SPRUCE ST - 802 SPENGLER ST - 802 STAGEORGE PL - 803 STAGEORGE PL - 803 STAGEORGE PL - 804 ST JOSEPH PL - 804 ST JOSEPH PL - 804 ST MARYS CT - 806 STALLION CT - 805 STALLION WY - 809 STALLION WY - 809 STALLION CT - 808 STANISLAUS ST - 810 STANISLAUS ST - 810 STANISLAUS ST - 812 STARR AVE - 813 STEPLING OAK DR - 814 STERLING OAK DR - 814 STERLING RIDGE DR - 815 STENLING LN - 820 SAMO 88 STUART PL - 821 STRATHAVEN CT - 819 STRATHAVEN CT - 819 STRATHAVEN CT - 819 SUMMERTON LN - 829 SUMMERTON LN - 829 SUMMERTON LN - 829 SUMMERTON LN - 829 SUMMERDALE AVE - 826 SUMMERDALE AVE - 826 | SOUTH AVE - 795 | 1303-A | 37 |
| SPARKLE CT - 797 1113 68 SPENGLER WY - 798 100578 72 SPENGLER WY - 798 578 0 SPENGLER WY - 798 579 83 SPIRIT CT - 799 3396 82 SPOONBILL WY - 800 3700 55 SPRINGVILLE WY - 801 2205 67 SPRUCE ST - 802 542 64 SPRUCE ST - 802 545-A 9 SPRUCE ST - 802 545-A 9 SPRUCE ST - 802 546-A 9 ST GEORGE PL - 803 3074-A 76 ST GEORGE PL - 803 3077 72 ST JOSEPH PL - 804 3198 72 ST LOUIS CT - 805 2077 48 ST MARYS CT - 806 2024 39 ST PATRICK PL - 807 3196-A 85 STALLION WY - 809 1065 74 STANISLAUS ST - 810 1424 19 STARR AVE - 812 1691 68 STARR AVE - 812 1692 67 STARR AVE | SOUTH AVE - 795 | 1304 | 66 |
| SPENGLER WY - 798 100578 72 SPENGLER WY - 798 578 0 SPENGLER WY - 798 579 83 SPIRIT CT - 799 3396 82 SPOONBILL WY - 800 3700 55 SPRINGVILLE WY - 801 2205 67 SPRUCE ST - 802 542 64 SPRUCE ST - 802 545-4 9 SPRUCE ST - 802 546-A 9 SPRUCE ST - 802 546-A 9 ST GEORGE PL - 803 3074-A 76 ST GEORGE PL - 803 3077 72 ST JOSEPH PL - 804 3198 72 ST LOUIS CT - 805 2077 48 ST PATRICK PL - 807 3196-A 85 STALLION WY - 809 1065 74 STALLION WY - 809 1065 74 STANISLAUS ST - 810 1424 19 STARR AVE - 812 1691 68 STARR AVE - 812 1691 68 STARR AVE - 812 1693 77 STERLING O | SOUZA AVE - 796 | 1422 | 48 |
| SPENGLER WY - 798 578 579 83 SPENGLER WY - 798 579 83 SPIRIT CT - 799 3396 82 SPOONBILL WY - 800 3700 55 SPRINGVILLE WY - 801 2205 67 SPRUCE ST - 802 542 64 SPRUCE ST - 802 545-5 SPRUCE ST - 802 546-A 9 SPRUCE ST - 802 546-A 9 ST GEORGE PL - 803 3074-A 76 ST GEORGE PL - 803 3077-72 ST JOSEPH PL - 804 3198 72 ST LOUIS CT - 805 2077 48 ST MARYS CT - 806 2024 39 ST PATRICK PL - 807 3196-A 85 STALLION WY - 809 1065 74 STALLION CT - 808 1066 73 STANISLAUS ST - 810 1424 19 STANLEY AVE - 811 3129 31 STARR AVE - 812 1691 68 STARR AVE - 812 1692 67 STARR AVE - 812 1693 77 STARR AVE - 812 1699 73 STEPHEN PL - 813 752 30 STEPHEN PL - 813 752 30 STERLING OAK DR - 814 3342 84 STERLING RIDGE DR - 815 3611-A 84 STERN WY - 816 2653-A 45 STROLLING LN - 820 3480 88 STUART PL - 821 784 SUMMERTON LN - 829 3046-A 82 SUMMERDALE AVE - 825 | SPARKLE CT - 797 | 1113 | 68 |
| SPENGLER WY - 798 579 83 SPIRIT CT - 799 3396 82 SPOONBILL WY - 800 3700 55 SPRINGVILLE WY - 801 2205 67 SPRUCE ST - 802 542 64 SPRUCE ST - 802 545-A 9 SPRUCE ST - 802 546-A 9 ST GEORGE PL - 803 3074-A 76 ST GEORGE PL - 803 3077 72 ST JOSEPH PL - 804 3198 72 ST LOUIS CT - 805 2077 48 ST MARYS CT - 806 2024 39 ST PATRICK PL - 807 3196-A 85 STALLION WY - 809 1065 74 STALLION WY - 809 1065 74 STANISLAUS ST - 810 1424 19 STANISLAUS ST - 810 1424 19 STARR AVE - 812 1691 68 STARR AVE - 812 1691 68 STARR AVE - 812 1692 67 STARR AVE - 812 1698 59 STEPHEN | SPENGLER WY - 798 | 100578 | 72 |
| SPIRIT CT - 799 3396 82 SPOONBILL WY - 800 3700 55 SPRINGVILLE WY - 801 2205 67 SPRUCE ST - 802 542 64 SPRUCE ST - 802 543-A 9 SPRUCE ST - 802 546-A 9 ST GEORGE PL - 803 3074-A 76 ST GEORGE PL - 803 3077 72 ST JOSEPH PL - 804 3198 72 ST LOUIS CT - 805 2077 48 ST MARYS CT - 806 2024 39 ST PATRICK PL - 807 3196-A 85 STALLION WY - 809 1065 74 STANISLAUS ST - 810 1424 19 STANLEY AVE - 811 3129 31 STARR AVE - 812 1691 68 STARR AVE - 812 1693 77 STARR AVE - 812 1693 77 STEPHEN PL - 813 752 30 STEPHEN PL - 813 752 30 STERLING OAK DR - 814 3342 84 STEVENOT CT - 817 2215 62 STONE CT - 818 1257< | SPENGLER WY - 798 | 578 | 0 |
| SPOONBILL WY - 800 3700 55 SPRINGVILLE WY - 801 2205 67 SPRUCE ST - 802 542 64 SPRUCE ST - 802 543-A 9 SPRUCE ST - 802 546-A 9 ST GEORGE PL - 803 3074-A 76 ST GEORGE PL - 803 3077 72 ST JOSEPH PL - 804 3198 72 ST LOUIS CT - 805 2077 48 ST MARYS CT - 806 2024 39 STALLION WY - 809 1065 74 STALLION CT - 808 1066 73 STANISLAUS ST - 810 1424 19 STANLEY AVE - 811 3129 31 STARR AVE - 812 1691 68 STARR AVE - 812 1692 67 STARR AVE - 812 1699 73 STEPHEN PL - 813 752 30 STERLING OAK DR - 814 3342 84 STERLING RIDGE DR - 815 3611-A 84 STEVENOT CT - 817 2215 62 STONE CT - 818 1257 78 STRATHAVEN CT - 819 | SPENGLER WY - 798 | 579 | 83 |
| SPRINGVILLE WY - 801 2205 67 SPRUCE ST - 802 542 64 SPRUCE ST - 802 543-A 9 SPRUCE ST - 802 546-A 9 ST GEORGE PL - 803 3074-A 76 ST GEORGE PL - 803 3077 72 ST JOSEPH PL - 804 3198 72 ST LOUIS CT - 805 2077 48 ST MARYS CT - 806 2024 39 ST PATRICK PL - 807 3196-A 85 STALLION WY - 809 1065 74 STALLION CT - 808 1066 73 STANISLAUS ST - 810 1424 19 STANRISLAUS ST - 810 1424 19 STARR AVE - 812 1691 68 STARR AVE - 812 1692 67 STARR AVE - 812 1693 77 STARR AVE - 812 1699 73 STEPHEN PL - 813 752 30 STERLING OAK DR - 814 3342 84 STERN WY - 816 2653-A 45 STEVENOT CT - 817 2215 62 STONE CT - 818 12 | SPIRIT CT - 799 | 3396 | 82 |
| SPRUCE ST - 802 543-A 9 SPRUCE ST - 802 545-A 9 SPRUCE ST - 802 546-A 9 ST GEORGE PL - 803 3074-A 76 ST GEORGE PL - 803 3077 72 ST JOSEPH PL - 804 3198 72 ST LOUIS CT - 805 2077 48 ST MARYS CT - 806 2024 39 ST PATRICK PL - 807 3196-A 85 STALLION WY - 809 1065 74 STALLION CT - 808 1066 73 STANISLAUS ST - 810 1424 19 STANLEY AVE - 811 3129 31 STARR AVE - 812 1691 68 STARR AVE - 812 1692 67 STARR AVE - 812 1693 77 STARR AVE - 812 1699 73 STEPHEN PL - 813 752 30 STERLING OAK DR - 814 3342 84 STERN WY - 816 2653-A 45 STEVENOT CT - 817 2215 62 STONE CT - 818 1257 78 STRATHAVEN CT - 819 2238< | SPOONBILL WY - 800 | 3700 | 55 |
| SPRUCE ST - 802 543-A 9 SPRUCE ST - 802 545 5 SPRUCE ST - 802 546-A 9 ST GEORGE PL - 803 3074-A 76 ST GEORGE PL - 804 3198 72 ST JOSEPH PL - 804 3198 72 ST LOUIS CT - 805 2077 48 ST MARYS CT - 806 2024 39 ST PATRICK PL - 807 3196-A 85 STALLION WY - 809 1065 74 STALLION CT - 808 1066 73 STANISLAUS ST - 810 1424 19 STANIEY AVE - 811 3129 31 STARR AVE - 812 1691 68 STARR AVE - 812 1691 68 STARR AVE - 812 1693 77 STARR AVE - 812 1699 73 STERLING OAK DR - 814 3342 84 STERLING RIDGE DR - 815 3611-A 84 STERN WY - 816 2653-A 45 STEVENOT CT - 817 2215 62 STONE CT - 818 1257 78 STRATHAVEN CT - 819 2238 58 STROLLING LN - 820 3480 88 SUMMERTON LN - 829 3044-A 83 SUMMERTON LN - 829 3046-A 82 SUMMERDALE AVE - 826 3618 88 | SPRINGVILLE WY - 801 | 2205 | 67 |
| SPRUCE ST - 802 545 5 SPRUCE ST - 802 546-A 9 ST GEORGE PL - 803 3074-A 76 ST GEORGE PL - 803 3077 72 ST JOSEPH PL - 804 3198 72 ST LOUIS CT - 805 2077 48 ST MARYS CT - 806 2024 39 ST PATRICK PL - 807 3196-A 85 STALLION WY - 809 1065 74 STALLION CT - 808 1066 73 STANISLAUS ST - 810 1424 19 STANISLAUS ST - 810 1424 19 STANLEY AVE - 811 3129 31 STARR AVE - 812 1691 68 STARR AVE - 812 1692 67 STARR AVE - 812 1693 77 STEPHEN PL - 813 752 30 STERLING OAK DR - 814 3342 84 STERLING RIDGE DR - 815 3611-A 84 STEVENOT CT - 817 2215 62 STONE CT - 818 1257 78 STRATHAVEN CT - 819 2238 58 STROLLING LN - 820 | SPRUCE ST - 802 | 542 | 64 |
| SPRUCE ST - 802 546-A 9 ST GEORGE PL - 803 3074-A 76 ST GEORGE PL - 803 3077 72 ST JOSEPH PL - 804 3198 72 ST LOUIS CT - 805 2077 48 ST MARYS CT - 806 2024 39 ST PATRICK PL - 807 3196-A 85 STALLION WY - 809 1065 74 STALLION CT - 808 1066 73 STANISLAUS ST - 810 1424 19 STANLEY AVE - 811 3129 31 STARR AVE - 812 1691 68 STARR AVE - 812 1692 67 STARR AVE - 812 1693 77 STARR AVE - 812 1698 59 STEPHEN PL - 813 752 30 STERLING OAK DR - 814 3342 84 STERLING RIDGE DR - 815 3611-A 84 STEVENOT CT - 817 2215 62 STONE CT - 818 1257 78 STRATHAVEN CT - 819 2238 58 STROLLING LN - 820 3480 88 STUART PL - 821 | SPRUCE ST - 802 | 543-A | 9 |
| ST GEORGE PL - 803 3074-A 76 ST GEORGE PL - 803 3077 72 ST JOSEPH PL - 804 3198 72 ST LOUIS CT - 805 2077 48 ST MARYS CT - 806 2024 39 ST PATRICK PL - 807 3196-A 85 STALLION WY - 809 1065 74 STALLION CT - 808 1066 73 STANISLAUS ST - 810 1424 19 STANLEY AVE - 811 3129 31 STARR AVE - 812 1691 68 STARR AVE - 812 1692 67 STARR AVE - 812 1693 77 STARR AVE - 812 1699 73 STARR AVE - 812 1699 73 STEPHEN PL - 813 752 30 STERLING OAK DR - 814 3342 84 STERLING RIDGE DR - 815 3611-A 84 STERN WY - 816 2653-A 45 STEVENOT CT - 818 1257 78 STRATHAVEN CT - 819 2238 58 STROLLING LN - 820 3480 88 STUART PL - 821 784 34 SUGAR OAK DR - 822 3360-A 85 SUMMERTON LN - 829 3046-A 82 SUMMERTON LN - 829 3044-A 83 SUMMERTON LN - 829 3046-A 82 | SPRUCE ST - 802 | 545 | 5 |
| ST GEORGE PL - 803 3077 72 ST JOSEPH PL - 804 3198 72 ST LOUIS CT - 805 2077 48 ST MARYS CT - 806 2024 39 ST PATRICK PL - 807 3196-A 85 STALLION WY - 809 1065 74 STALLION CT - 808 1066 73 STANISLAUS ST - 810 1424 19 STANLEY AVE - 811 3129 31 STARR AVE - 812 1691 68 STARR AVE - 812 1692 67 STARR AVE - 812 1693 77 STARR AVE - 812 1698 59 STARR AVE - 812 1699 73 STEPHEN PL - 813 752 30 STERLING OAK DR - 814 3342 84 STERLING RIDGE DR - 815 3611-A 84 STERN WY - 816 2653-A 45 STEVENOT CT - 817 2215 62 STONE CT - 818 1257 78 STRATHAVEN CT - 819 2238 58 STROLLING LN - 820 3480 88 STUART PL - 821 < | SPRUCE ST - 802 | 546-A | 9 |
| ST JOSEPH PL - 804 ST LOUIS CT - 805 ST MARYS CT - 806 ST MARYS CT - 806 ST PATRICK PL - 807 STALLION WY - 809 STALLION CT - 808 STALLION CT - 808 STANISLAUS ST - 810 STANLEY AVE - 811 STARR AVE - 812 STEPHEN PL - 813 STEPHEN PL - 813 STEPHEN PL - 813 STERLING OAK DR - 814 STERN WY - 816 STEVENOT CT - 817 STRATHAVEN CT - 819 STUART PL - 821 SUMMERTON LN - 829 SUMMERTON LN - 829 SUMMERFIELD DR - 827 SUMMERDALE AVE - 826 | ST GEORGE PL - 803 | 3074-A | 76 |
| ST LOUIS CT - 805 2077 48 ST MARYS CT - 806 2024 39 ST PATRICK PL - 807 3196-A 85 STALLION WY - 809 1065 74 STALLION CT - 808 1066 73 STANISLAUS ST - 810 1424 19 STANLEY AVE - 811 3129 31 STARR AVE - 812 1691 68 STARR AVE - 812 1692 67 STARR AVE - 812 1693 77 STARR AVE - 812 1698 59 STARR AVE - 812 1699 73 STEPHEN PL - 813 752 30 STERLING OAK DR - 814 3342 84 STERLING RIDGE DR - 815 3611-A 84 STEVENOT CT - 817 2215 62 STONE CT - 818 1257 78 STRATHAVEN CT - 819 2238 58 STROLLING LN - 820 3480 88 STUART PL - 821 784 34 SUGAR OAK DR - 822 3360-A 85 SUMMERTON LN - 829 3046-A 82 SUMMERTON LN - 829 | ST GEORGE PL - 803 | 3077 | 72 |
| ST MARYS CT - 806 2024 39 ST PATRICK PL - 807 3196-A 85 STALLION WY - 809 1065 74 STALLION CT - 808 1066 73 STANISLAUS ST - 810 1424 19 STANLEY AVE - 811 3129 31 STARR AVE - 812 1691 68 STARR AVE - 812 1692 67 STARR AVE - 812 1693 77 STARR AVE - 812 1698 59 STARR AVE - 812 1699 73 STEPHEN PL - 813 752 30 STERLING OAK DR - 814 3342 84 STERLING RIDGE DR - 815 3611-A 84 STEVENOT CT - 817 2215 62 STONE CT - 818 1257 78 STRATHAVEN CT - 819 2238 58 STROLLING LN - 820 3480 88 STUART PL - 821 784 34 SUGAR OAK DR - 822 3360-A 85 SUMMERTON LN - 829 3044-A 83 SUMMERTON LN - 829 3046-A 82 SUMMERTOALE AVE - 826 </td <td>ST JOSEPH PL - 804</td> <td>3198</td> <td>72</td> | ST JOSEPH PL - 804 | 3198 | 72 |
| ST PATRICK PL - 807 3196-A 85 STALLION WY - 809 1065 74 STALLION CT - 808 1066 73 STANISLAUS ST - 810 1424 19 STANLEY AVE - 811 3129 31 STARR AVE - 812 1691 68 STARR AVE - 812 1692 67 STARR AVE - 812 1693 77 STARR AVE - 812 1698 59 STARR AVE - 812 1699 73 STEPHEN PL - 813 752 30 STERLING OAK DR - 814 3342 84 STERLING RIDGE DR - 815 3611-A 84 STEVENOT CT - 817 2215 62 STONE CT - 818 1257 78 STRATHAVEN CT - 819 2238 58 STROLLING LN - 820 3480 88 STUART PL - 821 784 34 SUGAR OAK DR - 822 3360-A 85 SUMMERTON LN - 829 3044-A 83 SUMMERTON LN - 829 3046-A 82 SUMMERDALE AVE - 826 3618 88 | ST LOUIS CT - 805 | 2077 | 48 |
| STALLION WY - 809 1065 74 STALLION CT - 808 1066 73 STANISLAUS ST - 810 1424 19 STANLEY AVE - 811 3129 31 STARR AVE - 812 1691 68 STARR AVE - 812 1692 67 STARR AVE - 812 1693 77 STARR AVE - 812 1698 59 STARR AVE - 812 1699 73 STEPHEN PL - 813 752 30 STERLING OAK DR - 814 3342 84 STERLING RIDGE DR - 815 3611-A 84 STERN WY - 816 2653-A 45 STEVENOT CT - 817 2215 62 STONE CT - 818 1257 78 STRATHAVEN CT - 819 2238 58 STROLLING LN - 820 3480 88 STUART PL - 821 784 34 SUGAR OAK DR - 822 3360-A 85 SUMMERTON LN - 829 3044-A 83 SUMMERTON LN - 829 3046-A 82 SUMMERDALE AVE - 826 3618 88 | ST MARYS CT - 806 | 2024 | 39 |
| STALLION CT - 808 1066 73 STANISLAUS ST - 810 1424 19 STANLEY AVE - 811 3129 31 STARR AVE - 812 1691 68 STARR AVE - 812 1692 67 STARR AVE - 812 1693 77 STARR AVE - 812 1698 59 STARR AVE - 812 1699 73 STEPHEN PL - 813 752 30 STERLING OAK DR - 814 3342 84 STERLING RIDGE DR - 815 3611-A 84 STEVENOT CT - 817 2215 62 STONE CT - 818 1257 78 STRATHAVEN CT - 819 2238 58 STROLLING LN - 820 3480 88 STUART PL - 821 784 34 SUGAR OAK DR - 822 3360-A 85 SUMMERTON LN - 829 3044-A 83 SUMMERTON LN - 829 3046-A 82 SUMMERDALE AVE - 826 3618 88 | ST PATRICK PL - 807 | 3196-A | 85 |
| STANISLAUS ST - 810 1424 19 STANLEY AVE - 811 3129 31 STARR AVE - 812 1691 68 STARR AVE - 812 1692 67 STARR AVE - 812 1693 77 STARR AVE - 812 1698 59 STARR AVE - 812 1699 73 STEPHEN PL - 813 752 30 STERLING OAK DR - 814 3342 84 STERLING RIDGE DR - 815 3611-A 84 STERN WY - 816 2653-A 45 STEVENOT CT - 817 2215 62 STONE CT - 818 1257 78 STRATHAVEN CT - 819 2238 58 STROLLING LN - 820 3480 88 STUART PL - 821 784 34 SUGAR OAK DR - 822 3360-A 85 SUMMERTON LN - 829 3044-A 83 SUMMERTON LN - 829 3046-A 82 SUMMERPIELD DR - 827 3442 58 SUMMERDALE AVE - 826 3618 88 | STALLION WY - 809 | 1065 | 74 |
| STANLEY AVE - 811 3129 31 STARR AVE - 812 1691 68 STARR AVE - 812 1692 67 STARR AVE - 812 1693 77 STARR AVE - 812 1698 59 STARR AVE - 812 1699 73 STEPHEN PL - 813 752 30 STERLING OAK DR - 814 3342 84 STERLING RIDGE DR - 815 3611-A 84 STEVENOT CT - 816 2653-A 45 STEVENOT CT - 817 2215 62 STONE CT - 818 1257 78 STRATHAVEN CT - 819 2238 58 STROLLING LN - 820 3480 88 STUART PL - 821 784 34 SUGAR OAK DR - 822 3360-A 85 SUMMERTON LN - 829 3044-A 83 SUMMERTON LN - 829 3046-A 82 SUMMERFIELD DR - 827 3442 58 SUMMERDALE AVE - 826 3618 88 | STALLION CT - 808 | 1066 | 73 |
| STARR AVE - 812 1691 68 STARR AVE - 812 1692 67 STARR AVE - 812 1693 77 STARR AVE - 812 1698 59 STARR AVE - 812 1699 73 STEPHEN PL - 813 752 30 STERLING OAK DR - 814 3342 84 STERLING RIDGE DR - 815 3611-A 84 STERN WY - 816 2653-A 45 STEVENOT CT - 817 2215 62 STONE CT - 818 1257 78 STRATHAVEN CT - 819 2238 58 STROLLING LN - 820 3480 88 STUART PL - 821 784 34 SUGAR OAK DR - 822 3360-A 85 SUMMERTON LN - 829 3044-A 83 SUMMERTON LN - 829 3046-A 82 SUMMERFIELD DR - 827 3442 58 SUMMERDALE AVE - 826 3618 88 | STANISLAUS ST - 810 | 1424 | 19 |
| STARR AVE - 812 1692 67 STARR AVE - 812 1693 77 STARR AVE - 812 1698 59 STARR AVE - 812 1699 73 STEPHEN PL - 813 752 30 STERLING OAK DR - 814 3342 84 STERLING RIDGE DR - 815 3611-A 84 STERN WY - 816 2653-A 45 STEVENOT CT - 817 2215 62 STONE CT - 818 1257 78 STRATHAVEN CT - 819 2238 58 STROLLING LN - 820 3480 88 STUART PL - 821 784 34 SUGAR OAK DR - 822 3360-A 85 SUMMERTON LN - 829 3044-A 83 SUMMERTON LN - 829 3046-A 82 SUMMERFIELD DR - 827 3442 58 SUMMERDALE AVE - 826 3618 88 | STANLEY AVE - 811 | 3129 | 31 |
| STARR AVE - 812 1693 77 STARR AVE - 812 1698 59 STARR AVE - 812 1699 73 STEPHEN PL - 813 752 30 STERLING OAK DR - 814 3342 84 STERLING RIDGE DR - 815 3611-A 84 STERN WY - 816 2653-A 45 STEVENOT CT - 817 2215 62 STONE CT - 818 1257 78 STRATHAVEN CT - 819 2238 58 STROLLING LN - 820 3480 88 STUART PL - 821 784 34 SUGAR OAK DR - 822 3360-A 85 SUMMERTON LN - 829 3044-A 83 SUMMERTON LN - 829 3046-A 82 SUMMERFIELD DR - 827 3442 58 SUMMERDALE AVE - 826 3618 88 | STARR AVE - 812 | 1691 | 68 |
| STARR AVE - 812 1698 59 STARR AVE - 812 1699 73 STEPHEN PL - 813 752 30 STERLING OAK DR - 814 3342 84 STERLING RIDGE DR - 815 3611-A 84 STERN WY - 816 2653-A 45 STEVENOT CT - 817 2215 62 STONE CT - 818 1257 78 STRATHAVEN CT - 819 2238 58 STROLLING LN - 820 3480 88 STUART PL - 821 784 34 SUGAR OAK DR - 822 3360-A 85 SUMMERTON LN - 829 3044-A 83 SUMMERTON LN - 829 3046-A 82 SUMMERFIELD DR - 827 3442 58 SUMMERDALE AVE - 826 3618 88 | STARR AVE - 812 | 1692 | 67 |
| STARR AVE - 812 1699 73 STEPHEN PL - 813 752 30 STERLING OAK DR - 814 3342 84 STERLING RIDGE DR - 815 3611-A 84 STERN WY - 816 2653-A 45 STEVENOT CT - 817 2215 62 STONE CT - 818 1257 78 STRATHAVEN CT - 819 2238 58 STROLLING LN - 820 3480 88 STUART PL - 821 784 34 SUGAR OAK DR - 822 3360-A 85 SUMMERTON LN - 829 3044-A 83 SUMMERTON LN - 829 3046-A 82 SUMMERFIELD DR - 827 3442 58 SUMMERDALE AVE - 826 3618 88 | STARR AVE - 812 | 1693 | 77 |
| STEPHEN PL - 813 752 30 STERLING OAK DR - 814 3342 84 STERLING RIDGE DR - 815 3611-A 84 STERN WY - 816 2653-A 45 STEVENOT CT - 817 2215 62 STONE CT - 818 1257 78 STRATHAVEN CT - 819 2238 58 STROLLING LN - 820 3480 88 STUART PL - 821 784 34 SUGAR OAK DR - 822 3360-A 85 SUMMERTON LN - 829 3044-A 83 SUMMERTON LN - 829 3046-A 82 SUMMERFIELD DR - 827 3442 58 SUMMERDALE AVE - 826 3618 88 | STARR AVE - 812 | 1698 | 59 |
| STERLING OAK DR - 814 3342 84 STERLING RIDGE DR - 815 3611-A 84 STERN WY - 816 2653-A 45 STEVENOT CT - 817 2215 62 STONE CT - 818 1257 78 STRATHAVEN CT - 819 2238 58 STROLLING LN - 820 3480 88 STUART PL - 821 784 34 SUGAR OAK DR - 822 3360-A 85 SUMMERTON LN - 829 3044-A 83 SUMMERTON LN - 829 3046-A 82 SUMMERFIELD DR - 827 3442 58 SUMMERDALE AVE - 826 3618 88 | STARR AVE - 812 | 1699 | 73 |
| STERLING RIDGE DR - 815 3611-A 84 STERN WY - 816 2653-A 45 STEVENOT CT - 817 2215 62 STONE CT - 818 1257 78 STRATHAVEN CT - 819 2238 58 STROLLING LN - 820 3480 88 STUART PL - 821 784 34 SUGAR OAK DR - 822 3360-A 85 SUMMERTON LN - 829 3044-A 83 SUMMERTON LN - 829 3046-A 82 SUMMERFIELD DR - 827 3442 58 SUMMERDALE AVE - 826 3618 88 | STEPHEN PL - 813 | 752 | 30 |
| STERN WY - 816 2653-A 45 STEVENOT CT - 817 2215 62 STONE CT - 818 1257 78 STRATHAVEN CT - 819 2238 58 STROLLING LN - 820 3480 88 STUART PL - 821 784 34 SUGAR OAK DR - 822 3360-A 85 SUMMERTON LN - 829 3044-A 83 SUMMERTON LN - 829 3046-A 82 SUMMERFIELD DR - 827 3442 58 SUMMERDALE AVE - 826 3618 88 | STERLING OAK DR - 814 | 3342 | 84 |
| STEVENOT CT - 817 2215 62 STONE CT - 818 1257 78 STRATHAVEN CT - 819 2238 58 STROLLING LN - 820 3480 88 STUART PL - 821 784 34 SUGAR OAK DR - 822 3360-A 85 SUMMERTON LN - 829 3044-A 83 SUMMERTON LN - 829 3046-A 82 SUMMERFIELD DR - 827 3442 58 SUMMERDALE AVE - 826 3618 88 | STERLING RIDGE DR - 815 | 3611-A | 84 |
| STONE CT - 818 1257 78 STRATHAVEN CT - 819 2238 58 STROLLING LN - 820 3480 88 STUART PL - 821 784 34 SUGAR OAK DR - 822 3360-A 85 SUMMERTON LN - 829 3044-A 83 SUMMERTON LN - 829 3046-A 82 SUMMERFIELD DR - 827 3442 58 SUMMERDALE AVE - 826 3618 88 | STERN WY - 816 | 2653-A | 45 |
| STRATHAVEN CT - 819 2238 58 STROLLING LN - 820 3480 88 STUART PL - 821 784 34 SUGAR OAK DR - 822 3360-A 85 SUMMERTON LN - 829 3044-A 83 SUMMERTON LN - 829 3046-A 82 SUMMERFIELD DR - 827 3442 58 SUMMERDALE AVE - 826 3618 88 | STEVENOT CT - 817 | 2215 | 62 |
| STROLLING LN - 820 3480 88 STUART PL - 821 784 34 SUGAR OAK DR - 822 3360-A 85 SUMMERTON LN - 829 3044-A 83 SUMMERTON LN - 829 3046-A 82 SUMMERFIELD DR - 827 3442 58 SUMMERDALE AVE - 826 3618 88 | STONE CT - 818 | 1257 | 78 |
| STUART PL - 821 784 34 SUGAR OAK DR - 822 3360-A 85 SUMMERTON LN - 829 3044-A 83 SUMMERTON LN - 829 3046-A 82 SUMMERFIELD DR - 827 3442 58 SUMMERDALE AVE - 826 3618 88 | STRATHAVEN CT - 819 | 2238 | 58 |
| SUGAR OAK DR - 822 3360-A 85 SUMMERTON LN - 829 3044-A 83 SUMMERTON LN - 829 3046-A 82 SUMMERFIELD DR - 827 3442 58 SUMMERDALE AVE - 826 3618 88 | STROLLING LN - 820 | 3480 | 88 |
| SUMMERTON LN - 829 3044-A 83 SUMMERTON LN - 829 3046-A 82 SUMMERFIELD DR - 827 3442 58 SUMMERDALE AVE - 826 3618 88 | STUART PL - 821 | 784 | 34 |
| SUMMERTON LN - 829 3046-A 82 SUMMERFIELD DR - 827 3442 58 SUMMERDALE AVE - 826 3618 88 | SUGAR OAK DR - 822 | 3360-A | 85 |
| SUMMERFIELD DR - 827 3442 58 SUMMERDALE AVE - 826 3618 88 | SUMMERTON LN - 829 | 3044-A | 83 |
| SUMMERDALE AVE - 826 3618 88 | SUMMERTON LN - 829 | 3046-A | 82 |
| | SUMMERFIELD DR - 827 | 3442 | 58 |
| SUMMERDALE AVE - 826 3619-A 90 | SUMMERDALE AVE - 826 | 3618 | 88 |
| | SUMMERDALE AVE - 826 | 3619-A | 90 |

| | : | : |
|------------------------|--------|----|
| | | |
| SUMMERSONG CT - 828 | 3623 | 92 |
| SUMMER GARDEN LN - 825 | 3625-A | 90 |
| SUMMER CREST DR - 824 | 3627-B | 95 |
| SUMMER CREST DR - 824 | 3627-C | 90 |
| SUMMER CREEK DR - 823 | 3647-A | 92 |
| SUN GARDEN CT - 830 | 89 | 65 |
| SUNBIRD DR - 831 | 2981-A | 82 |
| SUNDAY DR - 832 | 2874-A | 92 |
| SUNDAY DR - 832 | 2876-A | 88 |
| SUNKIST WY - 833 | 2979 | 88 |
| | | |
| SUNNY OAK DR - 835 | 3355 | 85 |
| SUNNY LN - 834 | 3474-A | 92 |
| SUNNYHILL DR - 836 | 2972-A | 92 |
| SUNNYHILL DR - 836 | 2976-A | 93 |
| SUNNYSIDE DR - 837 | 539-A | 37 |
| SUNNYWAY DR - 838 | 2646 | 94 |
| SUNSHINE WY - 840 | 2859-A | 91 |
| SUNSHINE CT - 839 | 2862 | 89 |
| SUN VALLEY CT - 101 | 100 | 84 |
| SUPREME CT - 841 | 3673 | 82 |
| SWAN PARK DR - 842 | 1566 | 92 |
| SYCAMORE ST - 843 | 1585 | 0 |
| SYCAMORE ST - 843 | 1586 | 30 |
| SYCAMORE ST - 843 | 1587-A | 37 |
| SYCAMORE ST - 843 | 1589 | 47 |
| SYLVA ST - 844 | 441 | 84 |
| SYLVIA CT - 845 | 729 | 69 |
| TAFT CT - 846 | 3751 | 78 |
| TAHAMA LN - 847 | 3468-A | 86 |
| | | |
| TAHOE DR - 848 | 2144 | 15 |
| TAHOE DR - 848 | 2145 | 0 |
| TAMMI WY - 849 | 2497 | 43 |
| TAMPA ST - 850 | 3236 | 0 |
| TANBARK LN - 851 | 3392 | 85 |
| TANBARK LN - 851 | 3393 | 83 |
| TAPESTRY WY - 852 | 2582-A | 88 |
| TAPESTRY WY - 852 | 2584 | 88 |
| TAPESTRY WY - 852 | 2585 | 88 |
| TAPESTRY WY - 852 | 2586 | 88 |
| TARTAN RD - 853 | 942-A | 88 |
| TASSIE CT - 854 | 800 | 82 |
| TAWNY LN - 855 | 1168-A | 87 |
| TEA ROSE ST - 856 | 3541-A | 84 |
| TEAKWOOD ST - 857 | 137 | 55 |
| TELLURIDE LN - 858 | 3679 | 84 |
| TEMPLE AVE - 859 | 2260-A | 1 |
| | | |

| TERESA CT - 860 | 2425 | 25 |
|-----------------------|--------|----|
| TERRALINDA DR - 861 | 3007 | 87 |
| TERRALINDA DR - 861 | 3008-A | 87 |
| THE BURL - 862 | 1381 | 0 |
| TIFFANY WY - 864 | 3595 | 89 |
| TIFFANY CT - 863 | 3596 | 83 |
| TIGERS DR - 865 | 2437-A | 93 |
| TIVERTON WY - 866 | 813 | 73 |
| TOKAY AVE - 867 | 1514 | 0 |
| TOKAY AVE - 867 | 1515 | 12 |
| TORNELL AVE - 868 | 2494 | 57 |
| TORNELL AVE - 868 | 2495 | 48 |
| TORRE CT - 869 | 2551 | 63 |
| TRADE WY - 870 | 582-A | 0 |
| TRADE WY - 870 | 582-B | 83 |
| TRADITIONS WY - 871 | 3300 | 85 |
| TRAIL WY - 872 | 3307-A | 87 |
| TRAIL WY - 872 | 3310-A | 86 |
| TRAMWAY PL - 873 | 1177 | 85 |
| TRAVIS CT - 874 | 1033 | 71 |
| TREASURE CT - 875 | 2848 | 88 |
| TRELLIS LN - 876 | 3634 | 79 |
| TRINITY CT - 877 | 3772 | 47 |
| TRINITY WY - 878 | 3781-A | 56 |
| TROTTER WY - 879 | 1219-A | 74 |
| TROY CT - 880 | 3238 | 54 |
| TULANE WY - 881 | 3187 | 47 |
| TURNSTONE DR - 882 | 3715-A | 66 |
| TUSCANY PL - 883 | 2741 | 76 |
| TYPHOON DR - 885 | 1223 | 83 |
| TYPHOON CT - 884 | 1224 | 89 |
| TYROLIA CT - 886 | 1118 | 57 |
| VAIL CT - 887 | 3689 | 91 |
| VALDOSTA DR - 888 | 1563 | 85 |
| VALENTINE CT - 889 | 754 | 73 |
| VALLEY VIEW DR - 890 | 940 | 33 |
| VALPARAISO DR - 891 | 2098-A | 13 |
| VAN BUREN CI - 892 | 3754 | 64 |
| VANDERBILT AVE - 893 | 3127 | 17 |
| VASCHE AVE - 894 | 3068 | 80 |
| VASCONCELLOS WY - 895 | 2693 | 83 |
| VASSAR AVE - 896 | 2169-A | 11 |
| VEECK DR - 897 | 2007 | 94 |
| VENTURE LN - 898 | 7 | 83 |
| VENTURE LN - 898 | 8 | 72 |
| VERMONT AVE - 899 | 1287-A | 40 |

| VERMONT AVE - 899 | 1289-A | 66 |
|----------------------------|----------|----|
| VERMONT AVE - 899 | 1292-A | 78 |
| VERONA AVE - 900 | 2729-A | 80 |
| VICTORIA CT - 901 | 1192 | 88 |
| VIEIRA WY - 902 | 3304-A | 85 |
| VILLA WOODS DR - 904 | 136 | 61 |
| VILLA ST - 903 | 1577-A | 19 |
| VILLAGE PARK CT - 905 | 2475 | 62 |
| VILLANOVA DR - 906 | 3178-A | 40 |
| VINTAGE DR - 907 | 3049-A | 85 |
| VIOLET WY - 908 | 2704 | 83 |
| VISCOUNT CT - 909 | 1190 | 81 |
| VISIONS DR - 910 | 2306 | 93 |
| VISIONS DR - 910 | 2307 | 87 |
| VITRINA CT - 911 | 3137 | 86 |
| VOLK AVE - 912 | 936-A | 2 |
| VOUMARD RANCH DR - 913 | 2619-A | 88 |
| W CANAL DR - 914 | 1924 | 0 |
| W CANAL DR - 914 | 1925 | 0 |
| W CANAL DR - 914 | 1926 | 0 |
| W CANAL DR - 914 | 1927 | 0 |
| W CANAL DR - 914 | 1928 | 0 |
| W CANAL DR - 914 | 1929 | 0 |
| W CANAL DR - 914 | 1930 | 0 |
| W CANAL DR - 914 | 1931 | 0 |
| W CANAL DR - 914 | 1933-A | 40 |
| W CANAL DR - 914 | 1935 E/B | 48 |
| W CANAL DR - 914 | 1935 W/B | 43 |
| W CANAL DR - 914 | 1936 | 81 |
| W CHAMBERLAIN DR - 915 | 1933-N/B | 45 |
| W CHAMBERLAIN DR - 915 | 1933-S/B | 50 |
| W CHRISTOFFERSEN PKWY - 9: | 2786 | 73 |
| W CHRISTOFFERSEN PKWY - 9: | 2787-A | 65 |
| W CHRISTOFFERSEN PKWY - 9: | 2789-A | 87 |
| W CHRISTOFFERSEN PKWY - 9: | 2791 | 66 |
| W CHRISTOFFERSEN PKWY - 9: | 2792 | 66 |
| W CHRISTOFFERSEN PKWY - 9: | 2793 | 13 |
| W CHRISTOFFERSEN PKWY - 9: | 2794 | 14 |
| W CHRISTOFFERSEN PKWY - 9: | 2795 | 13 |
| W F ST - 917 | 414 | 0 |
| W F ST - 917 | 415-A | 0 |
| W F ST - 917 | 417 | 0 |
| W F ST - 917 | 418-A | 55 |
| W F ST - 917 | 420-A | 0 |
| W GLENWOOD AVE - 918 | 4 | 0 |
| W GLENWOOD AVE - 918 | 5 | 78 |
| | • | - |

| W HAWKEYE AVE - 919 | 979 E/B | 81 |
|-------------------------|----------|----|
| W HAWKEYE AVE - 919 | 979 W/B | 81 |
| W HAWKEYE AVE - 919 | 980 E/B | 81 |
| W HAWKEYE AVE - 919 | 980 W/B | 81 |
| W HAWKEYE AVE - 919 | 981 E/B | 86 |
| W HAWKEYE AVE - 919 | 981 W/B | 86 |
| W LINWOOD AVE - 920 | 16 | 0 |
| W LINWOOD AVE - 920 | 17 | 0 |
| W LINWOOD AVE - 920 | 18-A | 17 |
| W LINWOOD AVE - 920 | 21-A | 4 |
| W LINWOOD AVE - 920 | 23 | 2 |
| W LINWOOD AVE - 920 | 24 | 0 |
| W MINNESOTA AVE - 921 | 2531-A | 64 |
| W MINNESOTA AVE - 921 | 2534-A | 67 |
| W MINNESOTA AVE - 921 | 2538-A | 6 |
| W MONTE VISTA AVE - 922 | 2761-E/B | 80 |
| W MONTE VISTA AVE - 922 | 2761-W/B | 80 |
| W MONTE VISTA AVE - 922 | 2763-E/B | 80 |
| W MONTE VISTA AVE - 922 | 2763-W/B | 80 |
| W MONTE VISTA AVE - 922 | 2765-E/B | 80 |
| W MONTE VISTA AVE - 922 | 2765-W/B | 80 |
| W MONTE VISTA AVE - 922 | 2767-E/B | 70 |
| W MONTE VISTA AVE - 922 | 2767-W/B | 68 |
| W MONTE VISTA AVE - 922 | 2769-E/B | 32 |
| W MONTE VISTA AVE - 922 | 2769-W/B | 12 |
| W MONTE VISTA AVE - 922 | 2771-E/B | 76 |
| W MONTE VISTA AVE - 922 | 2771-W/B | 63 |
| W MONTE VISTA AVE - 922 | 2772-E/B | 65 |
| W MONTE VISTA AVE - 922 | 2772-W/B | 70 |
| W MONTE VISTA AVE - 922 | 2775-E/B | 62 |
| W MONTE VISTA AVE - 922 | 2775-W/B | 78 |
| W MONTE VISTA AVE - 922 | 2776-E/B | 63 |
| W MONTE VISTA AVE - 922 | 2776-W/B | 63 |
| W MONTE VISTA AVE - 922 | 2777-A | 73 |
| W MONTE VISTA AVE - 922 | 2779 | 77 |
| W MONTE VISTA AVE - 922 | 2780-A | 67 |
| W OLIVE AVE - 923 | 374 | 32 |
| W OLIVE AVE - 923 | 375 | 78 |
| W OLIVE AVE - 923 | 376 | 80 |
| W OLIVE AVE - 923 | 377-A | 16 |
| W OLIVE AVE - 923 | 380 | 60 |
| W SPRINGER DR - 924 | 2826-A | 68 |
| W SPRINGER DR - 924 | 2988-A | 69 |
| W SPRINGER DR - 924 | 2991-B | 73 |
| W SPRINGER DR - 924 | 2991-C | 81 |
| W SPRINGER DR - 924 | 2995-A | 87 |

| | 2222 | 0.7 |
|----------------------|------------------|----------|
| W SPRINGER DR - 924 | 2999-A | 87 |
| W SPRINGER DR - 924 | 3002 | 87 |
| W SYRACUSE AVE - 925 | 2120 | 47 |
| W SYRACUSE AVE - 925 | 2121-A | 18 |
| W SYRACUSE AVE - 925 | 2123-A | 19 |
| W SYRACUSE AVE - 925 | 2125 | 19 |
| W TAYLOR RD - 926 | 1867 | 20 |
| W TAYLOR RD - 926 | 1868 | 0 |
| W TAYLOR RD - 926 | 1869 | 27 |
| W TAYLOR RD - 926 | 1870 | 0 |
| W TAYLOR RD - 926 | 1871 | 41 |
| W TAYLOR RD - 926 | 1872 | 0 |
| W TAYLOR RD - 926 | 1873 | 11 |
| W TAYLOR RD - 926 | 1874 | 10 |
| W TAYLOR RD - 926 | 1875 | 45 |
| W TAYLOR RD - 926 | 1876-A | 15 |
| W TAYLOR RD - 926 | 1878 | 4 |
| W TAYLOR RD - 926 | 1879 | 17 |
| W TUOLUMNE RD - 927 | 1075 | 0 |
| W TUOLUMNE RD - 927 | 1076-A | 77 |
| W TUOLUMNE RD - 927 | 2373 | 60 |
| W TUOLUMNE RD - 927 | 2374-A | 70 |
| W TUOLUMNE RD - 927 | 2374-A 2378-A | 60 |
| W TUOLUMNE RD - 927 | 2378-A 2383-A | 62 |
| | | |
| W TUOLUMNE RD - 927 | 2385-A | 69 45 |
| W TUOLUMNE RD - 927 | 2390 | 45 |
| W TUOLUMNE RD - 927 | 996 | 50 |
| W ZEERING RD - 928 | 3461-A | 28 |
| WABASH DR - 929 | 2102 | 22 |
| WAGNER DR - 930 | 73 | 56 |
| WAGTAIL WY - 931 | 3719 | 43 |
| WAKEFIELD RD - 932 | 2151 | 0 |
| WALDORF DR - 933 | 102190 | 68 |
| WALDORF DR - 933 | 2190 | 68 |
| WALLACE ST - 934 | 1519 | 5 |
| WALLACE ST - 934 | 1520 | 33 |
| WARP DR - 935 | 1253 | 87 |
| WATERTHRUSH WY - 936 | 3704-A | 71 |
| WAYSIDE DR - 937 | 2153 | 39 |
| WAYSIDE DR - 937 | 2154 | 0 |
| WAYSIDE DR - 937 | 2155-A | 0 |
| WAYSIDE DR - 937 | 2158 | 0 |
| WAYSIDE DR - 937 | 2159-A | 0 |
| WEDGEWOOD CT - 938 | 798 | 71 |
| WELLERMAN WY - 939 | 2420 | 12 |
| WELLINGTON LN - 940 | 2689-A | 83 |
| | | |

| WENDY WY - 941 | 3432-A | 82 |
|---|--------------|------------------|
| WENDY WY - 941 | 3436 | 87 |
| WEST AVE SOUTH - 943 | 1342-A | 8 |
| WEST AVE SOUTH - 943 | 1345 | 0 |
| WEST AVE SOUTH - 943 | 1346 | 3 |
| WEST AVE SOUTH - 943 | 549-A | 64 |
| WEST AVE SOUTH - 943 | 551-A | 10 |
| WEST AVE NORTH - 942 | 554-A | 47 |
| WEST MAIN ST - 944 | 100637 | 89 |
| WEST MAIN ST - 944 | 629 | 55 |
| WEST MAIN ST - 944 | 630 | 75 |
| WEST MAIN ST - 944 | 631 | 73 |
| WEST MAIN ST - 944 | 632 | 78 |
| WEST MAIN ST - 944 | 633 | 78 |
| WEST MAIN ST - 944 | 634-A | 75 |
| WEST MAIN ST - 944 | 634-B | 0 |
| WEST MAIN ST - 944 | 635 | 89 |
| WEST MAIN ST - 944 | 636-A | 89 |
| WEST MAIN ST - 944 | 638 | 89 |
| WEST MAIN ST - 944 | 639-A | 90 |
| WEST MAIN ST - 944 | 643-A | 93 |
| WEST MAIN ST - 944 | 648-A | 93 |
| WEST MAIN ST - 944 | 650-A | 75 |
| WESTBURY LN - 945 | 3055-A | 85 |
| WESTMINSTER LN - 946 | 2430-A | 93 |
| WESTMINSTER LN - 946 | 2431-A | 79 |
| WHISPER PL - 947 | 2878-A | 88 |
| WHISPERING PINES DR - 948 | 3139-A | 82 |
| WHISTLER CT - 949 | 3684 | 84 |
| WHITE OAK CT - 950 | 3582 | 84 |
| WICKEL ST - 951 | 2043 | 79 70 |
| WICKEL ST - 951 WILD LILAC DR - 952 | 2045 2935 | 70 95 |
| WILDTREE LN - 953 | | 93 93 |
| WILEY CT - 954 | 1885 2095 | 93 61 |
| WILLERT DR - 955 | 165 | 79 |
| WILLERT DR - 955 | 166-A | 63 |
| WILLIAMS AVE - 956 | 1315 | 46 |
| WILLIAMS AVE - 956 | 1313 | 29 |
| WILLOW LN - 958 | 83-A | 48 |
| WILLOW EN - 938 WILLOW GLEN WY - 957 | 950 | 93 |
| WINANS LN - 959 | 1240 | 79 |
| WINDAM CT - 960 | 3424 | 7 <i>9</i> 87 |
| WINDROSE DR - 961 | 2621 | 95 |
| WINDROSE DR - 961 | 2622 | 88 |
| WINTERPARK LN - 963 | 1019-A | 60 |
| | 1010 / (| |

| WINTER HAVEN DR - 962 | 3657-A | 84 |
|-----------------------|--------|----|
| WOLFE AVE - 964 | 1798-A | 25 |
| WOLFE AVE - 964 | 1801 | 39 |
| WOOD MINT DR - 965 | 2937-A | 88 |
| WOODLAND DR - 966 | 3031-A | 88 |
| WRIGHT ST - 967 | 3328 | 91 |
| WYNDFAIR DR - 968 | 946-A | 92 |
| XAVIER AVE - 969 | 2230 | 18 |
| YALE AVE - 970 | 3273 | 44 |
| YALE CT - 971 | 3274 | 78 |
| YALONDA LN - 972 | 3539 | 87 |
| YONAN CT - 973 | 3066 | 79 |
| YORKTOWN CT - 974 | 3251 | 57 |
| YOSEMITE ST - 975 | 2130 | 78 |
| YOSEMITE ST - 975 | 2131 | 77 |
| YOSEMITE ST - 975 | 2132 | 79 |
| YVONNE CT - 976 | 2553 | 30 |
| ZACH CT - 977 | 1244 | 73 |
| ZEPHYR CT - 978 | 767 | 84 |
| ZINA LN - 979 | 1724-A | 88 |
| ZINFANDEL LN - 980 | 1506-A | 0 |
| ZINFANDEL LN - 980 | 1508 | 9 |
| ZINFANDEL LN - 980 | 1509 | 1 |
| | | |
| | | |
| | | |
| | | |
| | | |
| | | |
| | | |
| | | |
| | | |
| | | |
| | | |
| | | |
| | | |
| | | |
| | | |
| | | |
| | | |
| | | |
| | | |
| | | |
| | | |
| | | |
| | | |
| | | |




City of Turlock 156 S. Broadway Suite 150 Turlock, CA 95380 (209) 668-5520

| Functional Class | Surface | Condition Category | Treatment Type | Treatment | Cost/Sq Yd, except Seal Cracks in LF: | Doill | Yrs Between Surface Seals | # of Surface Seals before Overlay |
|------------------|---------|-----------------------------|-----------------------|--------------------------|---|-------|------------------------------|---|
| Arterial | AC | I - Very Good | Crack Treatment | DO NOTHING | \$0.00 | 99 | | |
| | | | Surface Treatment | MICROSURFACING | \$8.51 | | 7 | |
| | | | Restoration Treatment | DO NOTHING | \$0.00 | | | 99 |
| | | II - Good, Non-Load Related | | AR CAPE SEAL | \$13.39 | | | |
| A | | III - Good, Load Related | | AR CAPE SEAL W/DIGOUTS | \$14.95 | | | |
| | | IV - Poor | | MILL AND 3 IN OVERLAY | \$34.75 | | | |
| | | V - Very Poor | | RECONSTRUCT SURFACE (AC) | \$65.60 | | | |
| | AC/AC | I - Very Good | Crack Treatment | DO NOTHING | \$0.00 | 99 | | |
| | | | Surface Treatment | MICROSURFACING | \$8.51 | | 7 | |
| | | | Restoration Treatment | DO NOTHING | \$0.00 | | | 99 |
| | | II - Good, Non-Load Related | | AR CAPE SEAL | \$13.39 | | | |
| | | III - Good, Load Related | | AR CAPE SEAL W/DIGOUTS | \$14.95 | | | |
| | | IV - Poor | | MILL AND 3 IN OVERLAY | \$34.75 | | | |
| | | V - Very Poor | | RECONSTRUCT SURFACE (AC) | \$65.60 | | | |
| | AC/PCC | I - Very Good | Crack Treatment | DO NOTHING | \$0.00 | 99 | | |
| | | | Surface Treatment | MICROSURFACING | \$8.51 | | 7 | |
| | | | Restoration Treatment | DO NOTHING | \$0.00 | | | 99 |
| | | II - Good, Non-Load Related | | AR CAPE SEAL | \$13.39 | | | |
| | | III - Good, Load Related | | AR CAPE SEAL W/DIGOUTS | \$14.95 | | | |
| | | IV - Poor | | MILL AND 3 IN OVERLAY | \$34.75 | | | |
| | | V - Very Poor | | RECONSTRUCT SURFACE (AC) | \$65.60 | | | |



City of Turlock 156 S. Broadway Suite 150 Turlock, CA 95380 (209) 668-5520

| Functional Class | Surface | Condition Category | Treatment Type | Treatment | Cost/Sq Yd, except Seal Cracks in LF: | Yrs Between Crack Seals | Yrs Between Surface Seals | # of Surface Seals before Overlay |
|------------------|---------|-----------------------------|-----------------------|------------------------------|---|----------------------------|------------------------------|---|
| Arterial | PCC | PCC I - Very Good | Crack Treatment | DO NOTHING | \$0.00 | 3 | | |
| | | | Surface Treatment | DO NOTHING | \$0.00 | | 99 | |
| | | | Restoration Treatment | DO NOTHING | \$0.00 | | | 100 |
| | | II - Good, Non-Load Related | | DO NOTHING | \$0.00 | | | |
| | | III - Good, Load Related | | DO NOTHING | \$0.00 | | | |
| | | IV - Poor | | THICK (3 IN) AC OVERLAY | \$35.75 | | | |
| | | V - Very Poor | | RECONSTRUCT SURFACE (PCC) | \$65.60 | | | |
| | ST | I - Very Good | Crack Treatment | DO NOTHING | \$0.00 | 9 | | |
| | | | Surface Treatment | DO NOTHING | \$0.00 | | 99 | |
| | | | Restoration Treatment | DO NOTHING | \$0.00 | | | 100 |
| | | II - Good, Non-Load Related | | SINGLE CHIP SEAL | \$1.11 | | | |
| | | III - Good, Load Related | | SINGLE CHIP SEAL | \$1.51 | | | |
| | | IV - Poor | | SINGLE CHIP SEAL | \$1.92 | | | |
| | | V - Very Poor | | THICK AC OVERLAY(2.5 INCHES) | \$7.67 | | | |



City of Turlock 156 S. Broadway Suite 150 Turlock, CA 95380 (209) 668-5520

| Functional Class | Surface | Condition Category | Treatment Type | Treatment | Cost/Sq Yd, except Seal Cracks in LF: | Yrs Between Crack Seals | Yrs Between Surface Seals | # of Surface Seals before Overlay |
|------------------|---------|-----------------------------|-----------------------|----------------------------|---|----------------------------|------------------------------|---|
| Collector | AC | I - Very Good | Crack Treatment | DO NOTHING | \$0.00 | 99 | | |
| | | | Surface Treatment | SLURRY SEAL | \$4.45 | | 7 | |
| | | | Restoration Treatment | DO NOTHING | \$0.00 | | | 99 |
| | | II - Good, Non-Load Related | | MICROSURFACING | \$8.81 | | | |
| | | III - Good, Load Related | | AR CAPE SEAL | \$13.93 | | | |
| | | IV - Poor | | MILL AND 2.5 IN OVERLAY | \$31.18 | | | |
| | | V - Very Poor | | RECONSTRUCT SURFACE (AC) | \$58.63 | | | |
| | AC/AC | AC/AC I - Very Good | Crack Treatment | DO NOTHING | \$0.00 | 99 | | |
| | | | Surface Treatment | SLURRY SEAL | \$4.45 | | 7 | |
| | | | Restoration Treatment | DO NOTHING | \$0.00 | | | 99 |
| | | II - Good, Non-Load Related | | MICROSURFACING | \$8.81 | | | |
| | | III - Good, Load Related | | AR CAPE SEAL | \$13.93 | | | |
| | | IV - Poor | | MILL AND 2.5 IN OVERLAY | \$31.18 | | | |
| | | V - Very Poor | | RECONSTRUCT SURFACE (AC) | \$58.63 | | | |
| | AC/PCC | I - Very Good | Crack Treatment | DO NOTHING | \$0.60 | 4 | | |
| | | | Surface Treatment | SLURRY SEAL | \$4.45 | | 7 | |
| | | | Restoration Treatment | DO NOTHING | \$0.00 | | | 99 |
| | | II - Good, Non-Load Related | | MICROSURFACING | \$8.81 | | | |
| | | III - Good, Load Related | | AR CAPE SEAL | \$13.93 | | | |
| | | IV - Poor | | MILL AND 2.5 IN OVERLAY | \$31.18 | | | |
| | | V - Very Poor | | RECONSTRUCT STRUCTURE (AC) | \$58.63 | | | |



City of Turlock 156 S. Broadway Suite 150 Turlock, CA 95380 (209) 668-5520

| Functional Class | Surface | Condition Category | Treatment Type | Treatment | Cost/Sq Yd, except Seal Cracks in LF: | 113 Detween | Yrs Between Surface Seals | # of Surface Seals before Overlay |
|------------------|---------|-----------------------------|-----------------------|------------------------------|---|-------------|------------------------------|---|
| Collector | PCC | I - Very Good | Crack Treatment | DO NOTHING | \$0.00 | 9 | | |
| | | | Surface Treatment | DO NOTHING | \$0.00 | | 99 | |
| | | | Restoration Treatment | DO NOTHING | \$0.00 | | | 100 |
| | | II - Good, Non-Load Related | | DO NOTHING | \$1.11 | | | |
| | | III - Good, Load Related | | DO NOTHING | \$1.51 | | | |
| | | IV - Poor | | THICK AC OVERLAY(2.5 INCHES) | \$33.47 | | | |
| | | V - Very Poor | | RECONSTRUCT STRUCTURE (AC) | \$61.96 | | | |
| | ST | I - Very Good | Crack Treatment | DO NOTHING | \$0.00 | 9 | | |
| | | | Surface Treatment | DO NOTHING | \$0.00 | | 99 | |
| | | | Restoration Treatment | DO NOTHING | \$0.00 | | | 100 |
| | | II - Good, Non-Load Related | | SINGLE CHIP SEAL | \$1.11 | | | |
| | | III - Good, Load Related | | SINGLE CHIP SEAL | \$1.51 | | | |
| | | IV - Poor | | SINGLE CHIP SEAL | \$1.92 | | | |
| | | V - Very Poor | | THICK AC OVERLAY(2.5 INCHES) | \$7.47 | | | |



City of Turlock 156 S. Broadway Suite 150 Turlock, CA 95380 (209) 668-5520

| Functional Class | Surface | Condition Category | Treatment Type | Treatment | Cost/Sq Yd, except Seal Cracks in LF: | Yrs Between Crack Seals | Yrs Between Surface Seals | # of Surface Seals before Overlay | | | | | | |
|-------------------|---------|-----------------------------|-----------------------|----------------------------|---|----------------------------|------------------------------|---|--|--------------|---------|--|--|--|
| Residential/Local | AC | I - Very Good | Crack Treatment | DO NOTHING | \$0.00 | 99 | | | | | | | | |
| | | | Surface Treatment | SLURRY SEAL | \$4.25 | | 7 | | | | | | | |
| | | | Restoration Treatment | DO NOTHING | \$0.00 | | | 99 | | | | | | |
| | | II - Good, Non-Load Related | | MICROSURFACING | \$15.86 | | | | | | | | | |
| | | III - Good, Load Related | | AR CAPE SEAL | \$21.73 | | | | | | | | | |
| | | IV - Poor | | MILL AND 2 IN OVERLAY | \$35.47 | | | | | | | | | |
| | | V - Very Poor | | RECONSTRUCT SURFACE (AC) | \$58.31 | | | | | | | | | |
| | AC/AC | I - Very Good | Crack Treatment | DO NOTHING | \$0.00 | 99 | | | | | | | | |
| | | | Surface Treatment | SLURRY SEAL | \$4.25 | | 7 | | | | | | | |
| | | | Restoration Treatment | DO NOTHING | \$0.00 | | | 99 | | | | | | |
| | | II - Good, Non-Load Related | | MICROSURFACING | \$15.86 | | | | | | | | | |
| | | | | | | | | III - Good, Load Related | | AR CAPE SEAL | \$21.73 | | | |
| | | IV - Poor | | MILL AND 2 IN OVERLAY | \$35.47 | | | | | | | | | |
| | | V - Very Poor | | RECONSTRUCT STRUCTURE (AC) | \$58.31 | | | | | | | | | |
| | AC/PCC | I - Very Good | Crack Treatment | DO NOTHING | \$0.00 | 99 | | | | | | | | |
| | | | Surface Treatment | SLURRY SEAL | \$4.25 | | 7 | | | | | | | |
| | | | Restoration Treatment | DO NOTHING | \$0.00 | | | 99 | | | | | | |
| | | II - Good, Non-Load Related | | MICROSURFACING | \$15.86 | | | | | | | | | |
| | | III - Good, Load Related | | AR CAPE SEAL | \$21.73 | | | | | | | | | |
| | | IV - Poor | | MILL AND 2 IN OVERLAY | \$35.47 | | | | | | | | | |
| | | V - Very Poor | | RECONSTRUCT STRUCTURE (AC) | \$58.31 | | | | | | | | | |



City of Turlock 156 S. Broadway Suite 150 Turlock, CA 95380 (209) 668-5520

| Functional Class | Surface | Condition Category | Treatment Type | Treatment | Cost/Sq Yd, except Seal Cracks in LF: | | Yrs Between Surface Seals | # of Surface Seals before Overlay |
|-------------------|---------|-----------------------------|-----------------------|------------------------------|---|---|------------------------------|---|
| Residential/Local | PCC | I - Very Good | Crack Treatment | DO NOTHING | \$0.00 | 4 | | |
| | | | Surface Treatment | DO NOTHING | \$0.00 | | 99 | |
| | | | Restoration Treatment | DO NOTHING | \$0.00 | | | 100 |
| | | II - Good, Non-Load Related | | DO NOTHING | \$0.00 | | | |
| | | III - Good, Load Related | | DO NOTHING | \$0.00 | | | |
| | | IV - Poor | | AC OVERLAY (2 INCHES) | \$31.18 | | | |
| | | V - Very Poor | | RECONSTRUCT STRUCTURE (AC) | \$58.31 | | | |
| | ST | T I - Very Good | Crack Treatment | DO NOTHING | \$0.00 | 9 | | |
| | | | Surface Treatment | DO NOTHING | \$0.00 | | 99 | |
| | | | Restoration Treatment | DO NOTHING | \$0.00 | | | 100 |
| | | II - Good, Non-Load Related | | SINGLE CHIP SEAL | \$1.11 | | | |
| | | III - Good, Load Related | | SINGLE CHIP SEAL | \$1.51 | | | |
| | | IV - Poor | | SINGLE CHIP SEAL | \$1.92 | | | |
| | | V - Very Poor | | THICK AC OVERLAY(2.5 INCHES) | \$7.27 | | | |



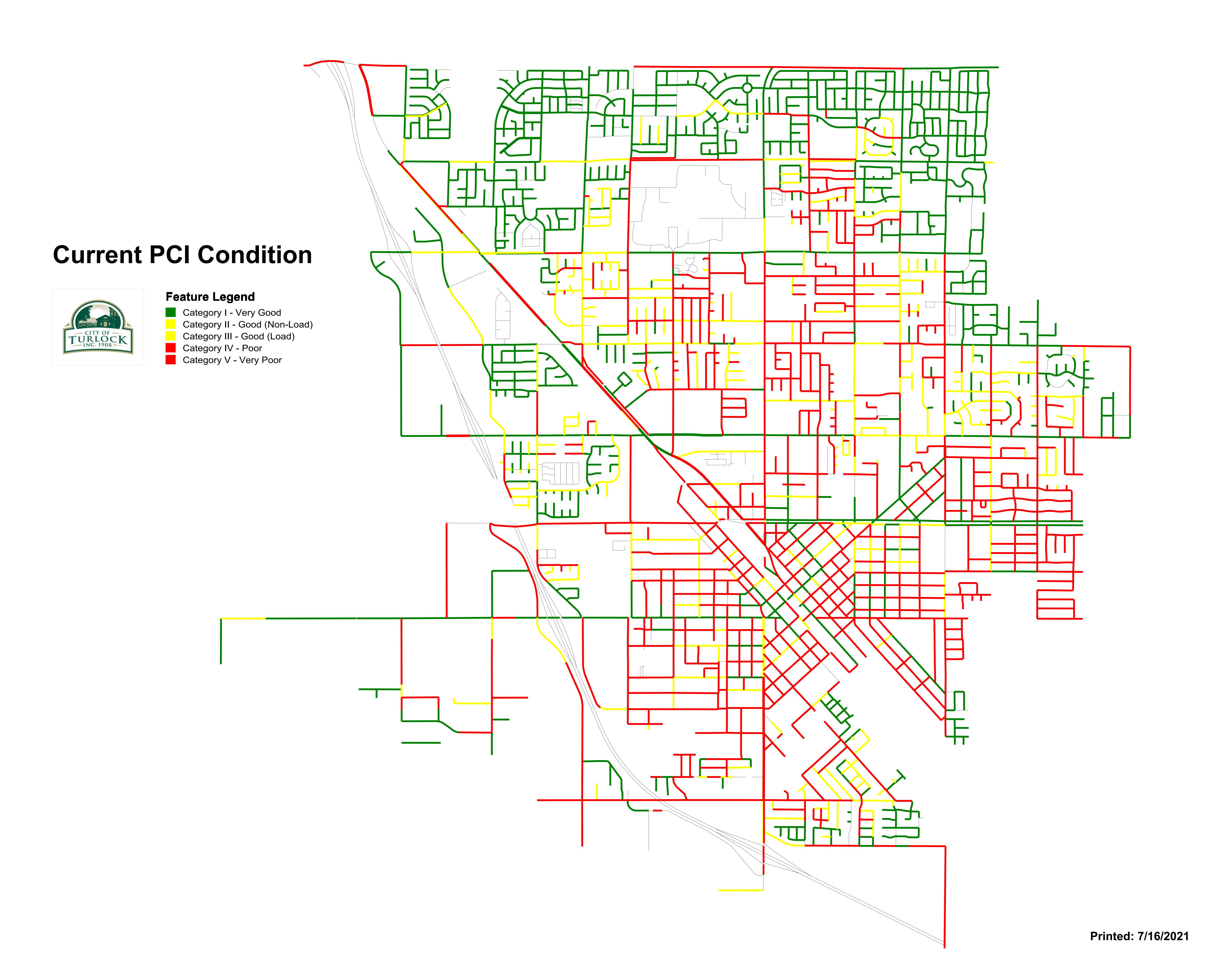
City of Turlock 156 S. Broadway Suite 150 Turlock, CA 95380 (209) 668-5520

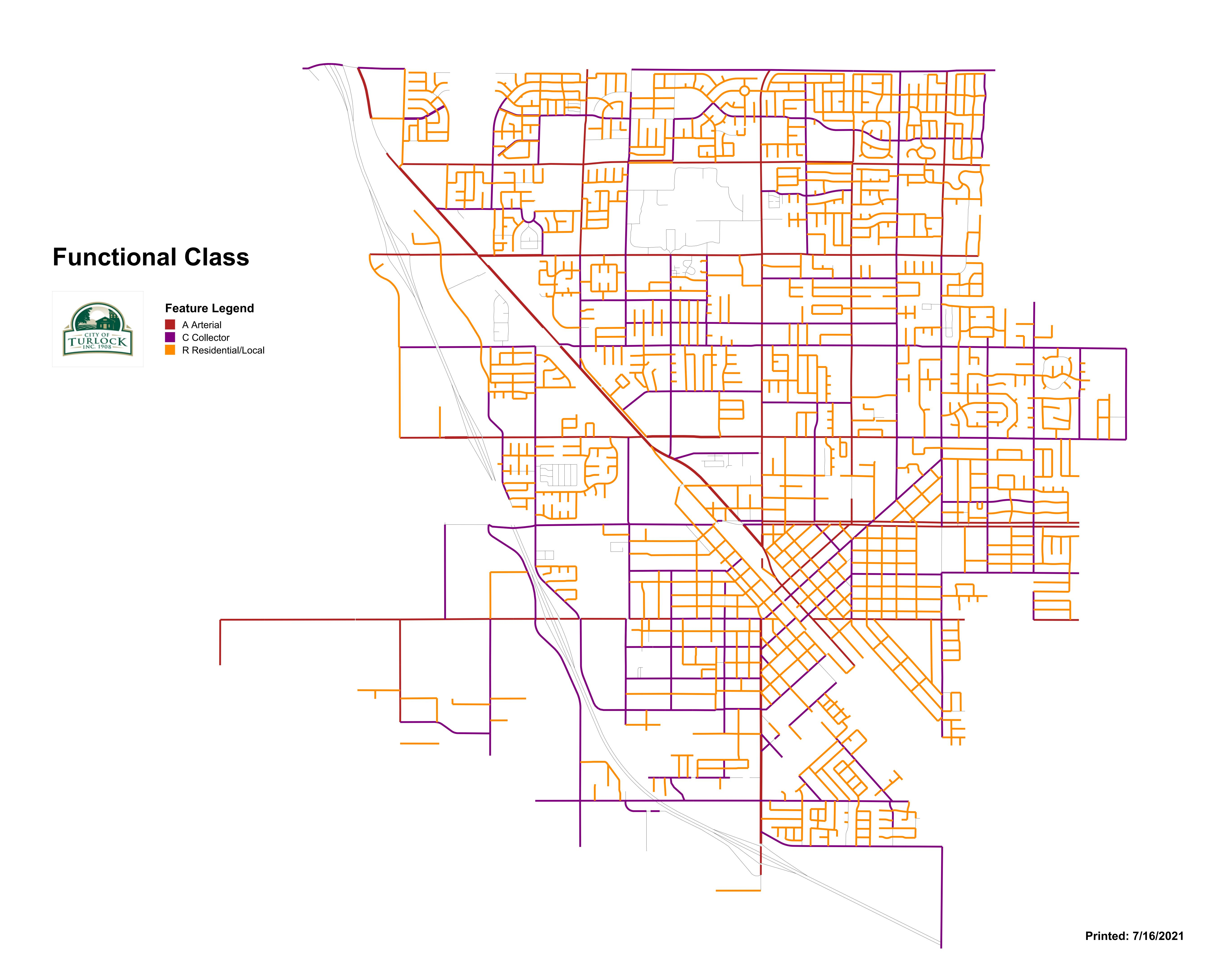
| Functional Class | Surface | Condition Category | Treatment Type | Treatment | Cost/Sq Yd, except Seal Cracks in LF: | 113 Detween | Yrs Between Surface Seals | # of Surface Seals before Overlay |
|------------------|---------|-----------------------------|-----------------------|------------------------------|---|-------------|------------------------------|---|
| Other | AC | I - Very Good | Crack Treatment | SEAL CRACKS | \$1.60 | 4 | | |
| | | | Surface Treatment | SINGLE CHIP SEAL | \$1.74 | | 8 | |
| | | | Restoration Treatment | MILL AND THIN OVERLAY | \$5.04 | | | 3 |
| | | II - Good, Non-Load Related | | SINGLE CHIP SEAL | \$1.11 | | | |
| | | III - Good, Load Related | | THIN AC OVERLAY(1.5 INCHES) | \$3.99 | | | |
| | | IV - Poor | | THICK AC OVERLAY(2.5 INCHES) | \$5.97 | | | |
| | | V - Very Poor | | RECONSTRUCT STRUCTURE (AC) | \$8.75 | | | |
| | AC/AC | C/AC I - Very Good | Crack Treatment | SEAL CRACKS | \$1.60 | 4 | | |
| | | | Surface Treatment | SINGLE CHIP SEAL | \$1.74 | | 8 | |
| | | | Restoration Treatment | MILL AND THIN OVERLAY | \$5.04 | | | 3 |
| | | II - Good, Non-Load Related | | DOUBLE CHIP SEAL | \$1.52 | | | |
| | | III - Good, Load Related | | HEATER SCARIFY & OVERLAY | \$5.95 | | | |
| | | IV - Poor | | HEATER SCARIFY & OVERLAY | \$6.14 | | | |
| | | V - Very Poor | | RECONSTRUCT STRUCTURE (AC) | \$8.75 | | | |
| | AC/PCC | I - Very Good | Crack Treatment | SEAL CRACKS | \$1.60 | 4 | | |
| | | | Surface Treatment | SINGLE CHIP SEAL | \$1.74 | | 8 | |
| | | | Restoration Treatment | MILL AND THIN OVERLAY | \$5.04 | | | 3 |
| | | II - Good, Non-Load Related | | DOUBLE CHIP SEAL | \$1.52 | | | |
| | | III - Good, Load Related | | HEATER SCARIFY & OVERLAY | \$5.95 | | | |
| | | IV - Poor | | HEATER SCARIFY & OVERLAY | \$6.14 | | | |
| | | V - Very Poor | | RECONSTRUCT STRUCTURE (AC) | \$8.75 | | | |



City of Turlock 156 S. Broadway Suite 150 Turlock, CA 95380 (209) 668-5520

| Functional Class | Surface | Condition Category | Treatment Type | Treatment | Cost/Sq Yd, except Seal Cracks in LF: | | Yrs Between Surface Seals | # of Surface Seals before Overlay |
|------------------|---------|-----------------------------|-----------------------|------------------------------|---|---|------------------------------|---|
| Other PC0 | PCC | I - Very Good | Crack Treatment | DO NOTHING | \$0.00 | 9 | | |
| | | | Surface Treatment | DO NOTHING | \$0.00 | | 99 | |
| | | | Restoration Treatment | DO NOTHING | \$0.00 | | | 100 |
| | | II - Good, Non-Load Related | | DO NOTHING | \$1.11 | | | |
| | | III - Good, Load Related | | DO NOTHING | \$1.51 | | | |
| | | IV - Poor | | THICK AC OVERLAY(2.5 INCHES) | \$1.92 | | | |
| | | V - Very Poor | | THICK AC OVERLAY(2.5 INCHES) | \$7.27 | | | |
| | ST | I - Very Good | Crack Treatment | DO NOTHING | \$0.00 | 9 | | |
| | | | Surface Treatment | DO NOTHING | \$0.00 | | 99 | |
| | | | Restoration Treatment | DO NOTHING | \$0.00 | | | 100 |
| | | II - Good, Non-Load Related | | SINGLE CHIP SEAL | \$1.11 | | | |
| | | III - Good, Load Related | | SINGLE CHIP SEAL | \$1.51 | | | |
| | | IV - Poor | | SINGLE CHIP SEAL | \$1.92 | | | |
| | | V - Very Poor | | THICK AC OVERLAY(2.5 INCHES) | \$7.27 | | | |







| AGREEMENT BETWEEN THE CITY OF TURLOCK and | | |
|---|--|--|
| for SERVICES | | |
| City Project No. XXXX-XX | | |
| THIS SERVICE AGREEMENT (the "Agreement") is entered into by and between the CITY OF TURLOCK, a California municipal corporation ("City"), an, a ("Professional"), on this day of 20 (the "Effective Date"). City and Professional may be collectively referred therein as the "Parties" or individually as "Party." There are no other parties to this Agreement. | | |
| RECITALS | | |
| A. City seeks to hire an independent contractor to perform professional services to assist City with the (the "Project"). | | |
| B. Professional has made a proposal to City to provide such professional services. A description of the services Professional proposes to provide is included in the Scope of Services in Exhibit A attached hereto and incorporated herein by reference ("Services"). City desires to retain Professional to perform the Services, subject to the terms and conditions set forth in the Agreement. | | |
| C. The Parties have outlined the schedule or timeline for providing the Service ("Completion Schedule"), which shall be included in the Scope of Services in Exhibit A | | |
| D. The Parties have outlined the rates and method of payment to Professional for it performance of the Services under this Agreement ("Compensation Schedule"), which shall be included in the Scope of Services in Exhibit A . | | |

the Parties agree as follows:

NOW, THEREFORE, in consideration of the promises and covenants set forth below,

AGREEMENT

| 1. Recitals. The recitals set forth above ("Recitals") are true and correct and are hereby incorporated into and made part of this Agreement by this reference. In the event of any inconsistency between the Recitals and Section 1 through 53 of this Agreement, Sections 1 through 53 shall prevail. |
|---|
| 2. Term. The term of this Agreement shall be years and will commence on the Effective Date and terminate on the day of , 20 ("Term") unless the Parties mutually agree in writing to terminate the Agreement earlier or extend the Term pursuant to this Agreement. |
| 3. Extension of Agreement. City may elect to extend this Agreement for () additional year () terms, on the same terms and conditions, upon issuing an "Election to Extend Agreement" letter executed by the City Manager to Professional thirty (30) days prior to the expiration of this Agreement. |
| 4. Effective Date . This Agreement shall only become effective once all of the Parties have executed the Agreement (the " <u>Effective Date</u> "). |
| 5. Work. |
| 5.1. Services . Subject to the terms and conditions set forth in this Agreement, Professional shall provide City the Services described in Exhibit A . Any request for Services not included in Exhibit A will be considered a request for additional or modified Services (" <u>Modification</u> " or " <u>Modifications</u> "). Professional shall not receive additional compensation for any Modification of the Services unless the Parties agree otherwise in a writing executed by both Parties. |
| 5.2. City Requested Modification of Services. City may, by written order, authorize Modifications to the Services described in Exhibit A. If such Modifications cause an increase in the cost or time required for performance of Professional's Services, the Parties shall enter into a written amendment to this Agreement to adjust the Services and the compensation to be paid to Professional and, if necessary, amend the Completion Schedule or Compensation Schedule. The Services, Completion Schedule, or Compensation Schedule shall not be revised unless City and |

5.3. Professional Requested Modification in Services. Professional shall not be compensated for work outside the Services described in this Agreement, unless, prior to the commencement of the Services:

Professional provides City with written notice that specific work requested by City or required to complete the Project is outside the agreed upon Services. Such notice shall: (1) be supported by substantial evidence that the work is outside the Services; (2) set forth the

upon by the Parties.

Professional's proposed course of action for completing the work and a specific request for City to approve the Modification to the Services; (3) set forth the Professional's proposed revisions, if any, to the Completion Schedule; and (4) set forth the Professional's proposed revisions, if any, to

| the Compensation Schedule; and |
|---|
| (b) City agrees that the work requires a Modification; |
| (c) City approves all adjustments, if any, to the Completion Schedule and Compensation Schedule; and |
| (d) The Parties execute a written amendment to this Agreement describing any Modification, together with any adjustment in the Completion Schedule and Compensation Schedule for Professional's work. Compensation for any additional Services shall not exceed Dollars (\$) per hour. |
| 6. Compensation. |
| 6.1. Amount, Time and Manner of Payment for Professional Services. City shall pay Professional according to the rates and timing set forth in the Compensation Schedule. Or each anniversary date of the Effective Date, Professional will be allowed to increase prices with thirty (30) days' written notice to City. Increases may not exceed increases in the San Francisco Oakland Consumer Price Index for all urban consumers or percentage increases in Professional's published prices, whichever is lower. In all cases, City may cancel this Agreement if a requested price increase is not acceptable. City's total compensation to Professional shall not exceed Dollars (\$ |
| 6.3. Subsequent Payments . City shall make monthly payments in the amount invoiced by Professional within thirty (30) calendar days of receiving such invoice. In the event that are amount of an invoice is in dispute, City shall inform Professional of the amount and basis for the dispute and may withhold the amount which is in dispute until the dispute has been resolved. |
| 6.4. Invoices. Professional shall provide City with monthly invoices sufficiently evidencing Professional's expenses and completion of the Services. All invoices furnished to City by Professional shall be in a form approved by City. The payments specified shall be the only payments made to Professional for performance of the Services, including compensation for any Modification. Professional shall submit all billings for Services to City within forty-five (45) days of the performance of such Services. City shall issue payment according to City's customary procedures and practices for issuing payments to independent contractors. |
| 7. Notice to Proceed . Professional shall not commence the performance of the Services until it has been given notice by City ("Notice to Proceed"), with which City shall also deliver the Deposit. |
| 8. Time of Performance. Professional warrants that it will commence performance of the Services within () calendar days of the date the agreement was executed and shall |
| CITY CONTRACT NO XXXX-XX 3 |

conform to the Completion Schedule. The time of performance is a material term of this Agreement relied on by City in entering into this Agreement.

- 9. Time and Personnel Devoted to Services. Professional shall devote such time and personnel to the performance of this Agreement, as is necessary to perform the Services in compliance with the Completion Schedule, Compensation Schedule, and this Agreement.
- 10. Performance by Qualified Personnel; No Subcontracting. Services under this Agreement shall be performed only by competent personnel under the supervision and direct employment of Professional. Professional will conform with City's reasonable requests regarding assignment of personnel, but all personnel, including those assigned at City's request, shall be supervised by Professional. Professional is prohibited from subcontracting this Agreement or any part of it unless such subcontracting is expressly approved by City in writing. Neither Party shall, on the basis of this Agreement, contract on behalf of, or in the name of the other Party. An agreement made in violation of this provision shall confer no rights on any Party and shall be null and void.
- 11. Representations of Professional. City relies upon the following representations by Professional in entering into this Agreement:
- 12.1. Qualifications. Professional represents that it is qualified to perform the Services provided in Exhibit A and that it possesses the necessary licenses and permits required to perform the Services or will obtain such licenses or permits prior to the time such licenses or permits are required. Professional shall also ensure that all subcontractors are similarly licensed and qualified. Professional and all subcontractors shall also obtain a business license from City before they commence performance of the Services. Professional represents and warrants to City that Professional shall, at Professional's sole cost and expense, keep in effect or obtain at all times during the Term of this Agreement, any licenses, permits, and approvals which are legally required for Professional to practice Professional's profession at the time the Services are rendered.
- 12.2. Professional Performance. Professional represents that all Services under this Agreement shall be performed in a professional manner and shall conform to the customs and standards of practice observed on similar, successfully completed projects by specialists in the Services to be provided. Professional shall adhere to accepted professional standards as set forth by relevant professional associations and shall perform all Services required under this Agreement in a manner consistent with generally accepted professional customs, procedures and standards for such Services. All work or products completed by Professional shall be completed using the best practices available for the profession. Professional agrees that, if a Service is not so performed, in addition to all of its obligations under this Agreement and at law, Professional shall re-perform or replace unsatisfactory Service at no additional expense to City.
- 12.3. No Waiver of Claims. The granting of any progress payment by City, or the receipt thereof by Professional, or any inspection, review, approval or oral statement by any representative of City, or state certification shall not, in any way, waive, limit, or replace any certification or approval procedures normally required or lessen the liability of Professional to re-perform or replace unsatisfactory Service, including, but not limited to, cases where the unsatisfactory

character of such Service may not have been apparent or detected at the time of such payment, inspection, review or approval.

- **12.4.** City's Remedies are Cumulative. Nothing in this Section shall constitute a waiver or limitation of any right or remedy, whether in equity or at law, which City or Professional may have under this Agreement or any applicable law. All rights and remedies of City, whether under this Agreement or applicable law, shall be cumulative.
- 12.5. No Conflict of Interest. Professional represents that no conflict of interest will be created under state or federal law by entering into or in carrying out this Agreement.
- 12. Conformity with Law and Safety. Professional shall observe and comply with all applicable laws, ordinances, codes and regulations of governmental agencies, including federal, state, municipal and local governing bodies having jurisdiction over any or all of the scope of Services, including all provisions of the Occupational Safety and Health Act of 1979 as amended, all California Occupational Safety and Health Regulations, the California Building Code, the Americans with Disabilities Act, any copyright, patent, or trademark law, and all other applicable federal, state, municipal and local safety regulations, appropriate trade association safety standards, and appropriate equipment manufacturer instructions. All Services performed by Professional must be in accordance with these laws, ordinances, codes and regulations. Professional's failure to comply with any laws, ordinances, codes, or regulations applicable to the performance of the Services hereunder shall constitute a breach of contract. In cases where standards conflict, the standard providing the highest degree of protection shall prevail.

If a death, serious personal injury or substantial property damage occurs in connection with the performance of this Agreement, Professional shall immediately notify City's risk manager by telephone. If any accident occurs in connection with this Agreement, Professional shall promptly submit a written report to City, in such form as City may require. This report shall include the following information: (a) name and address of the injured or deceased person(s); (b) name and address of Professional's subcontractor, if any; (c) name and address of Professional's liability insurance carrier; and (d) a detailed description of the accident, including whether any of City's equipment, tools or materials were involved.

If a release of a hazardous material, substance, or waste occurs in connection with the performance of this Agreement, Professional shall immediately notify City. Professional shall not store hazardous materials or hazardous waste within City limits without a proper permit from City.

13. Contact by Professional with Project Owner or Project Applicant. Unless otherwise set forth in the Services, neither Professional nor Professional's subcontractors shall directly contact the owner of the property involved in the Project or any party who is the applicant for the Project ("Interested Party"), or an employee or contractor of an Interested Party, on any matter relating to the Project without the prior consent of the Contractor Administrator. In no event shall Professional take any instructions or directions from an Interested Party on any matter pertaining to the Professional's Services to be performed for City under this Agreement.

14. Confidentiality. Professional understands and agrees that, in the performance of Services under this Agreement or in the contemplation thereof, Professional may have access to private or confidential information that may be owned or controlled by City and that such information may contain proprietary or confidential details, the disclosure of which to third parties may be damaging to City ("Confidential Information").

Professional shall not, either during or after the Term, disclose to any third party any Confidential Information without the prior written consent of City. If City gives Professional written authorization to make any such disclosure, Professional shall do so only within the limits and to the extent of that authorization. Professional may be directed or advised by the City Attorney on various matters relating to the performance of the Services on the Project or on other matters pertaining to the Project and, in such event, Professional agrees that it will treat all communications between itself, its employees and its subcontractors as being communications which are within the attorney-client privilege.

Notwithstanding the foregoing, Professional may disclose Confidential Information required to be disclosed under law, provided that, prior to disclosure, Professional shall first give notice to City and make a reasonable effort to obtain a protective order requiring that City's Confidential Information not be disclosed. This exception is limited to the extent disclosure is required under law.

- 15. Excusable Delays; Notice to Other Party of Delay. Professional shall not be in breach of this Agreement in the event that performance of Services is temporarily interrupted or discontinued due to a "Force Majeure" event which is defined as: riots, wars, sabotage, civil disturbances, insurrections, explosion, natural disasters such as floods, earthquakes, landslides, fires, strikes, lockouts and other labor disturbances or other catastrophic events, which are beyond the reasonable control of Professional. Force Majeure does not include: (a) Professional's financial inability to perform; (b) Professional's failure to obtain any necessary permits or licenses from other governmental agencies; or (c) Professional's failure to obtain the right to use the facilities of any public utility where such failure is due solely to the acts or omissions of the Professional.
- 16. Assignment Prohibited. No Party to this Agreement may assign any right or obligation pursuant to this Agreement. Any attempt or purported assignment of any right or obligation pursuant to this Agreement shall be void and of no effect.
- 17. Suspension of Services by City. City reserves the right to suspend Professional's Services under this Agreement when City determines that it is necessary to do so. When possible, City shall give Professional notice of such suspension and Professional shall, upon receipt of said notice, suspend all Services except any Services, the completion of which is authorized by the notice given by City. If the Services are suspended by City for more than sixty (60) consecutive days, for reasons other than the fault of the Professional, the Professional shall be compensated for Services performed prior to notice of such suspension. When the Project is resumed, the Professional's compensation shall be equitably adjusted by City to provide for expenses incurred by the interruption of the Services. In this regard, Professional shall furnish to City such financial information that, in the judgment of the City Manager, is necessary to determine the reasonable value of the Services rendered by Professional during the period when Services were suspended.

If the Parties are unable to agree upon the amount of extra compensation which is due to Professional within thirty (30) days of Professional resuming Services, the amount of such additional compensation, if any, that is required to appropriately compensate the Professional for its expenses incurred by the interruption of Services may, upon the request of either Party, be determined by arbitration conducted in accordance with the "Arbitration of Disputes" section of this Agreement. Such arbitration shall be commenced by the Professional no later than sixty (60) calendar days following the event which entitles the Parties to pursue arbitration unless the Parties agree in writing to an extended time period for commencement of arbitration. Unless otherwise agreed in writing, all Parties shall carry on the Services and perform their duties during any arbitration proceedings, and City shall continue to make payments for the Services in progress as required by this Agreement.

18. Ownership of Work Product. Any and all work, artwork, copy, posters, billboards, photographs, videotapes, audiotapes, systems designs, software, reports, designs, specifications, drawings, diagrams, surveys, source codes, professional or technical information or data, photographs, notes, letters, emails or any original works of authorship created by Professional or its subcontractors or subcontractors in connection with Services performed under this Agreement ("Products") shall be works for hire as defined under Title 17 of the United States Code, and all copyrights in such works are the property of City. In the event it is ever determined that any Product created by Professional or its subcontractors, or subcontractors under this Agreement, are not works for hire under U.S. law, Professional hereby assigns all copyrights to such Products to City. With the prior written approval of City's point of contact for the Project, Professional may retain and use copies of such Products for reference and as documentation of its experience and capabilities.

All Products shall become the property of City irrespective of where located or stored, and Professional agrees to deliver all such documents and information to City, without charge and in whatever form it exists, on the completion of the Professional's Services hereunder. Professional shall have no ownership interest in such Products.

All work product of Professional under this Agreement, including written information which City will cause to be distributed for either internal or public circulation, including both preliminary and final drafts, shall be delivered to City in both printed and electronic form, or as may be specified in **Exhibit A**.

When this Agreement is terminated, Professional agrees to return to City all documents, drawings, photographs and other written or graphic material, however produced, that it received from City, its contractors or agents, in connection with the performance of its Services under this Agreement. All materials shall be returned in the same condition as received.

19. Termination of Work by City for Its Convenience. City shall have the right to terminate this Agreement at any time for its convenience by giving notice of such termination to Professional. In the event City shall give such notice of termination, Professional shall cease rendering Services upon receipt of said notice given as required in this Agreement. If City terminates this Agreement:

- (a) Professional shall deliver copies of all Products prepared by it pursuant to this Agreement.
- (b) If City terminates this Agreement for convenience before City issues the Notice to Proceed to Professional or before Professional commences any Services hereunder, whichever last occurs, City shall not be obligated to make any payment to Professional. If City terminates this Agreement after City has issued the Notice to Proceed to Professional and after Professional has commenced performance under this Agreement, City shall pay Professional the reasonable value of the Services rendered by Professional pursuant to this Agreement prior to termination of this Agreement. City shall not in any manner be liable for Professional's actual or projected lost profits had Professional completed the Services. Professional shall furnish to City such financial information that, in the judgment of the City Manager, is necessary to determine the reasonable value of the Services rendered by Professional prior to termination. In the event of a dispute as to the reasonable value of the Services rendered by Professional prior to termination and the Parties are unable to agree upon said amount within sixty (60) calendar days following the date of the notice of termination by City, such dispute may, upon the request of either Party, be resolved by arbitration conducted in accordance with the "Arbitration of Disputes" section of this Agreement.
- (c) Except as provided in this Agreement, in no event shall City be liable for costs incurred by or on behalf of Professional after the date of the notice of termination.
- **20.** Assurance of Performance. If, at any time, City believes Professional may not be adequately performing its obligations under this Agreement or may fail to complete the Services as required by this Agreement, City may submit a written request to Professional for written assurances of performance and a plan to correct observed deficiencies in Professional's performance. Failure to provide written assurances subsequent to such written request, constitutes grounds to declare a breach under this Agreement.
- 21. Cancellation for Breach by Either Party. Should either Party fail to substantially perform its obligations in accordance with the provisions of this Agreement, the other Party shall thereupon have the right to cancel the Agreement by giving written notice and specifying the effective date of such cancellation. If City cancels this Agreement for breach and it is subsequently determined that Professional did not fail to substantially perform its obligations in accordance with this Agreement, then cancellation for breach by City shall be deemed, and treated, as termination for convenience.

Neither Party waives the right to recover damages against the other for breach of this Agreement, including any amount necessary to compensate City for all detriment proximately caused by Professional's failure to perform its obligations hereunder or which in the ordinary course of things would be likely to result therefrom. City reserves the right to offset such damages against any payments owed to Professional.

City shall not in any manner be liable for Professional's actual or projected lost profits had Professional completed the Services required by this Agreement.

22. Non-Discrimination. In its performance of the Services, Professional shall adhere to City's EEO Policy which states, "The City is committed to ensuring that all qualified individuals have a full and fair opportunity to compete in all phase of the hiring process and promotion, and to enjoy the benefits of employment with the City. All employees and applicants shall receive equal consideration and treatment in employment without regard to race, color, religion, gender, sexual orientation, national origin, age, disability, genetic information, marital status, amnesty, or status as a covered veteran in accordance with applicable federal or state statutes, the City's ordinances, resolutions, rules or regulations."

In addition, all agreements with sub-contractors will include language as required by the Office of Federal Contract Compliance Programs (OFCCP) that requires sub-contractors to maintain equal employment opportunity policies, and, as necessary, affirmative action policies.

23. Arbitration of Disputes. All claims, disputes, and other matters in question between City and Professional arising out of or relating to this Agreement or the breach thereof, including claims of Professional for extra compensation for Services related to the Project, shall be decided by arbitration before a single arbitrator in accordance with the provisions of Sections 1281 to 1284.2 of the California Code of Civil Procedure (the "Arbitration Laws") unless the Parties mutually agree otherwise. The provisions of Section 1283.05 of the Arbitration Laws apply to any arbitration proceeding except as otherwise provided in this Agreement. The arbitrator shall have authority to decide all issues between the Parties including, but not limited to, claims for extras, delay and liquidated damages, if any, provided for in this Agreement, matters involving defects in the work product of the Professional, rights to payment, and whether the necessary procedures for arbitration have been followed. The award rendered by the arbitrator shall be final, and judgment may be entered upon it in accordance with applicable law in any court having jurisdiction thereof.

Notice of the demand for arbitration shall be filed in writing with the other Party. The demand for arbitration shall be made within a reasonable time after the claim, dispute, or other matter in question has arisen, and in no event shall it be made after the date when institution of legal or equitable proceedings based on such claim, dispute, or other matter in question would be barred by the applicable statute of limitation.

The Parties shall jointly appoint an arbitrator within fifteen (15) calendar days of the date of giving of the notice of the demand for arbitration. If the Parties are unable to jointly agree upon the appointment of an arbitrator within said fifteen (15) calendar day period, and do not agree in writing to extend said period for a fixed period, then either Party may seek to have the arbitrator appointed by the Superior Court of Stanislaus County in accordance with the Arbitration Laws.

If any proceeding is brought to contest the right to arbitrate and it is determined that such right exists, the losing Party shall pay all costs and attorneys' fees incurred by the prevailing party.

In addition to the other rules of law which may be applicable to any arbitration hereunder, the following shall apply:

- (a) Promptly upon the filing of the arbitration, each Party shall be required to set forth in writing and to serve upon each other Party a detailed statement of its contentions of fact and law.
- (b) All parties to the arbitration shall be entitled to the discovery procedures as provided in Section 1283.05 of the California Code of Civil Procedure.
- (c) The arbitration shall be commenced and conducted as expeditiously as possible consistent with affording reasonable discovery as provided herein.
 - (d) These additional rules shall be implemented and applied by the arbitrator.

The costs of arbitration shall be borne by the Parties as determined by the arbitrator, but each Party shall bear its own attorney's fees associated with the dispute with the other Party and to the arbitration.

- **24. Insurance Coverage**. During the Term, the Professional shall maintain in full force and effect policies of insurance set forth herein, which shall be placed with insurers with a current A M Best's rating of no less than A VII and will provide City with written proof of said insurance. Professional shall maintain coverage as follows:
- **25.1. General Liability**. Professional shall carry general liability insurance in the amount of Two Million Dollars (\$2,000,000.00) per occurrence for bodily injury, personal injury, and property damage. If commercial general liability insurance or another form with a general aggregate limit is used, either the general aggregate limit shall apply separately to this Project or the general aggregate shall be Two Million Dollars (\$2,000,000.00).
- 25.2. Workers' Compensation Insurance and Employer's Liability. Professional shall carry workers' compensation insurance as required by the State of California under the Labor Code. Professional shall also carry employer's liability insurance in the amount of One Million Dollars (\$1,000,000.00) per accident, with a One Million Dollar (\$1,000,000.00) policy limit for bodily injury by disease, and a One Million Dollar (\$1,000,000.00) limit for each employee's bodily injury by disease.
- **25.3.** Errors and Omissions Liability. Professional shall carry errors and omissions liability insurance in the amount of no less than Two Million Dollars (\$2,000,000.00) per claim or greater if appropriate for the Professional's profession. Any deductibles or self-insured retentions must be declared to and approved by City. At the option of City, either the insurer shall reduce or eliminate such deductibles or self-insured retentions with respect to City, its elected and appointed councils, commissions, directors, officers, employees, agents, and representatives ("City's Agents"); or the Professional shall provide a financial guarantee satisfactory to City guaranteeing payment of losses and related investigations, claims administration and defense expenses.
- **25.4.** Commercial Automobile Liability. Professional shall carry commercial automobile liability insurance in the amount of One Million Dollars (\$1,000,000) or greater per occurrence for owned, leased, hired, and borrowed automobiles.

- 25.5. Waiver of Subrogation. With the exception of errors and omissions liability insurance, Professional hereby agrees to waive subrogation which any insurer of Professional may acquire from Professional by virtue of the payment of any loss. The commercial general liability policy and workers' compensation policy shall be endorsed to contain a waiver of subrogation in favor of City for all work performed by Professional, its agents, employees, independent contractors, and subcontractors. Professional agrees to obtain any endorsement that may be necessary to affect this waiver of subrogation.
- Additional Insurance Requirements. Within five (5) days of the Effective Date, 25. Professional shall provide City with certificates of insurance for all of the policies required under this Agreement ("Certificates"), excluding the required workers' compensation insurance. Such Certificates shall be kept current for the Term of the Agreement and Professional shall be responsible for providing updated copies and notifying City if a policy is cancelled, suspended, reduced, or voided. With the exception of the workers' compensation insurance, all of the insurance policies required in this Agreement shall: (a) provide that the policy will not be cancelled, allowed to expire, or materially reduced in coverage without at least thirty (30) days' prior written notice to City of such cancellation, expiration, or reduction and each policy shall be endorsed to state such; (b) name City, and City's Agents as additional insureds with respect to liability arising out of Services, work or operations performed by or on behalf of Professional; (c) cover products and completed operations of Professional, premises owned, occupied, or used by the Professional, or automobiles owned, leased, or hired or borrowed by the Professional; contain no special limitations on the scope of protection afforded to City; (d) be primary with respect to any insurance or self-insurance programs covering City or City's Agents and any insurance or selfinsurance maintained by City or City's Agents shall be in excess of Professional's insurance and shall not contribute to it; (e) contain standard separation of insured provisions; and (f) state that any failure to comply with reporting or other provisions of the policy including breaches of warranties shall not affect the coverage provided to City.
- **26. Indemnification by Professional**. To the fullest extent permitted by law (including, without limitation, California Civil Code sections 2782 and 2782.8), Professional shall defend with legal counsel reasonably acceptable to City, indemnify and hold harmless City and City's Agents from and against any and all claims, loss, cost, damage, injury (including, without limitation, injury to or death of an employee of Professional or its subcontractors), expense and liability of every kind, nature and description that arise out of, pertain to, or relate to acts or omissions of Professional, or any direct or indirect subcontractor, employee, contractor, representative or agent of Professional, or anyone that Professional controls (collectively "Liabilities"). Such obligations to defend, hold harmless, and indemnify City and City's Agents shall not apply to the extent that such Liabilities are caused in whole by the sole negligence, active negligence, or willful misconduct of City or City's Agents, but shall apply to all other Liabilities. With respect to third party claims against the Professional, the Professional waives any and all rights of any type of express or implied indemnity against City and City's Agents.
- 27. Liability of City. Notwithstanding any other provision of this Agreement, in no event shall City be liable, regardless of whether any claim is based on contract or tort, for any special, consequential, indirect or incidental damages, including, but not limited to, lost profits or revenue,

arising out of or in connection with this Agreement or the Services performed in connection with this Agreement.

- 28. Independent Contractor. At all times during the Term, Professional shall be deemed to be an independent contractor and shall be wholly responsible for the manner in which Professional performs the Services required under this Agreement. Professional shall be liable for its acts and omissions and those of its employees, contractors, subcontractors, representatives, volunteers, and its agents. Nothing contained herein shall be construed as creating an employment, agency or partnership relationship between City and Professional. City shall have the right to control Professional only insofar as the result of Professional's Services rendered pursuant to this Agreement; however, City shall not have the right to control the means by which Professional accomplishes Services rendered pursuant to this Agreement.
- **29. Professional Not Agent**. Except as City may specify in writing, Professional shall have no authority, express or implied, to act on behalf of City in any capacity whatsoever as an agent. Professional shall have no authority, express or implied, pursuant to this Agreement to bind City to any obligation whatsoever.
- **30.** Payment of Taxes and Other Expenses. Payment of any taxes, including California sales and use taxes, levied upon this Agreement, the transaction, or the Services or goods delivered pursuant hereto, shall be the obligation of Professional.
- 31. Notices. All notices shall be in writing and delivered in person or transmitted by certified mail, postage prepaid. Any Party hereto may at any time, by giving ten (10) days' written notice to the other Party hereto, designate any other address in substitution of the address to which such notice or communication shall be given. Such notices or communications shall be given to the Parties at their addresses set forth below.

| If to City: | City of Turlock Attn: Department Director 156 S. Broadway, Suite XXX Turlock, CA 95380-5461 |
|--------------------------|---|
| With courtesy copies to: | Petrulakis Law & Advocacy, APC Attn: George A. Petrulakis, Interim City Attorney P.O. Box 92 Modesto, California 95380 |
| If to Professional: | Attn: |

32. City Contract Administrator. City's contract administrator and contact person for this Agreement is:

156 S. Broadway, Suite 270
Turlock, California 95380-5456
Telephone: (209) 668-_____
E-mail: @turlock.ca.us

- **33. Interpretation.** As used herein, any gender includes each other gender, the singular includes the plural and vice versa.
- **34.** Use of City Project Number. Professional or its subcontractors agree to use the aforementioned City project number on all maps, drawings, submittals, billing, and written correspondence that involve City staff or contracted consultants. Nothing in this Section shall preclude Professional or its subcontractors from using their own project numbers for their own internal use.
- **35. Modification**. No alteration, amendment, modification, or termination of this Agreement shall be valid unless made in writing and executed by all of the Parties to this Agreement.
- **36. Waiver**. No covenant, term, or condition or the breach thereof shall be deemed waived, except by written consent of the Party against whom the waiver is claimed, and any waiver of the breach of any covenant, term, or condition shall not be deemed to be a waiver of any preceding or succeeding breach of the same or any other covenant, term, or condition.
- **37. Assignment**. No Party to this Agreement shall assign, transfer, or otherwise dispose of this Agreement, in whole or in part, to any individual, firm, or corporation without the prior written consent of the other Party. Subject to the forgoing provisions, this Agreement shall be binding upon, and inure to the benefit of, the respective successors and assigns of the Parties hereto.
- **38. Authority**. All Parties to this Agreement warrant and represent that they have the power and authority to enter into this Agreement and the names, titles, and capacities herein stated on behalf of any entities, persons, states, or firms represented or purported to be represented by such entities, persons, states or firms and that all former requirements necessary or required by state or federal law in order to enter into the Agreement have been fully complied with. Further, by entering into this Agreement, neither Party hereto shall have breached the terms or conditions of any other contract or agreement to which such Party is obligated, which such breach would have a material effect hereon.
- **39. Drafting and Ambiguities**. Each Party acknowledges that it has reviewed this Agreement with its own legal counsel, and based upon the advice of that counsel, freely entered into this Agreement. Each Party has participated fully in the review and revision of this Agreement. Any rule of construction that ambiguities are to be resolved against the drafting Party does not apply in interpreting this Agreement.
- **40. Governing Law**. This Agreement shall be governed by and construed in accordance with the laws of the state of California.

- **41. Venue**. Venue for all legal proceedings shall be in the Superior Court of the State of California, in and for the County of Stanislaus.
- 42. Severability. If this Agreement in its entirety is determined by a court to be invalid or unenforceable, this Agreement shall automatically terminate as of the date of final entry of judgment. If any provision of this Agreement shall be determined by a court to be invalid and unenforceable, or if any provision of this Agreement is rendered invalid or unenforceable according to the terms of any federal or state statute, which becomes effective after the Effective Date of this Agreement, the remaining provisions shall continue in full force and effect and shall be construed to give effect to the intent of this Agreement.
- **43. Counterparts.** This Agreement may be executed simultaneously, and in several counterparts, each of which shall be deemed an original, but which together shall constitute one and the same instrument.
- **44. Audit**. City shall have access at all reasonable times to all reports, contract records, contract documents, contract files, and personnel necessary to audit and verify Professional's charges to City under this Agreement.
- **45. Entire Agreement.** This Agreement, together with its specific references, attachments, and exhibits, constitutes the entire agreement of the Parties with respect to the subject matters hereof and supersedes any and all prior negotiations, understanding, and agreements with respect hereto, whether oral or written.
- **46. Supersedes Prior Agreement**. It is the intention of the Parties hereto that this Agreement shall supersede any prior agreements, discussions, commitments, or representations, whether written, electronic or oral, between the Parties with respect to the subject matter of this Agreement.
- **47. Mandatory and Permissive**. "Shall" and "will" and "agrees" are mandatory. "May" and "can" are permissive.
- **48.** Successors and Assigns. All representations, covenants, and warranties specifically set forth in this Agreement, by or on behalf of, or for the benefit of, any or all of the Parties hereto, shall be binding upon and inure to the benefit of such Party, its successors and assigns.
- **49. Headings**. Headings used in this Agreement are for reference purposes only and shall not be considered in construing this Agreement.
- **50.** Attorney's Fees and Costs. If any action at law or in equity not resolved pursuant to the "Arbitration of Disputes" section of this Agreement, including action for declaratory relief, is brought to enforce or interpret provisions of this Agreement, the prevailing Party shall be entitled to reasonable attorney's fees and costs, which may be set by the court in the same action or in a separate action brought for that purpose, in addition to any other relief to which such Party may be entitled.

| 51. Necessary Acts and Further Assurances. The Parties shall at their own cost and expens |
|---|
| execute and deliver such further documents and instruments and shall take such other actions a |
| may be reasonably required or appropriate to evidence or carry out the intent and purposes of thi |
| Agreement. |

52. Time is of the Essence. Time is of the essence in this Agreement for each covenant and term of a condition herein.

[Signatures on Following Page]

IN WITNESS WHEREOF, the Parties have caused this Agreement to be executed by and through their respective officers thereunto duly authorized.

| PROFESSIONAL | CITY |
|-----------------|---|
| , a | City of Turlock, a California municipal corporation |
| By: Print Name: | Toby Wells, P.E., City Manager |
| Title: | Date: |
| | APPROVED AS TO SUFFICIENCY: |
| | By:NAME, DIRECTOR |
| | APPROVED AS TO FORM: |
| | By: George A. Petrulakis, City Attorney |
| | ATTEST: |
| | By: |